Villages Area - US Hwy 301 Retail, Medical, Professional

837 S Main Street, Wildwood, FL 34785





Exclusively Listed By:

FRAN DANN-AKIN, SIOR

8550 NE 138th Lane, Suite 2000-B The Villages, FL 32159 fran@franakin.com

Direct: (352) 266-7795



Executive Summary

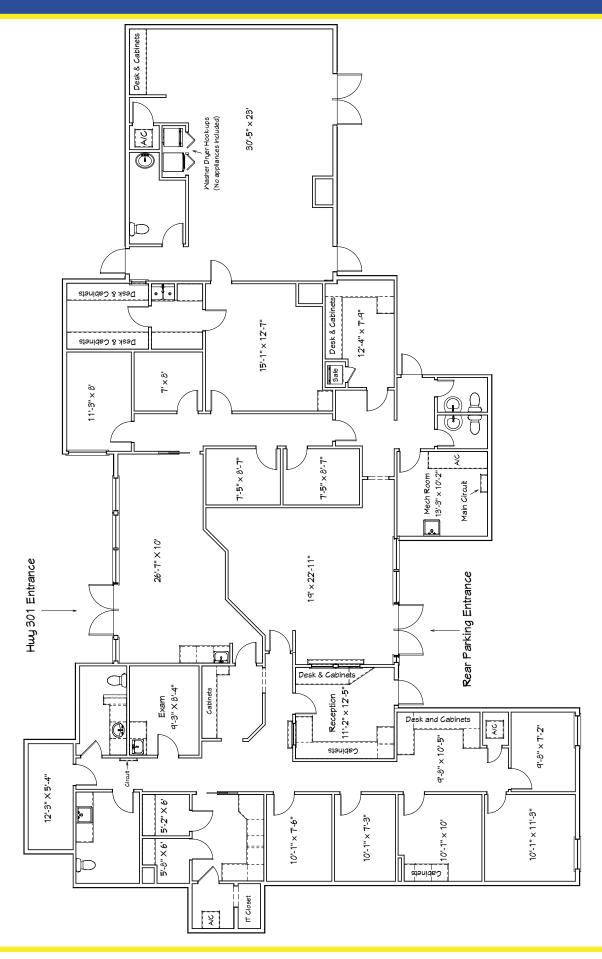
For Sale: \$1,250,000

Retail / Medical / Professional Office: Prime location, only 1 mile to Florida Turnpike and two miles to I-75. Located on the jugular vein to the heart of The Villages near Brownwood Town Square. Free standing building is on 3.03 acres.

- Free standing building
- 4,559 SF Total
- Year Built: 2005, 2019 Effective
- Sumter County Parcel ID: G07-055
- Abundant parking, 7 per 1,000 SF (+)
- 3.02 acres with room for expansion
- Average Traffic Count 28,500 per day
- City of Wildwood C1 Zoning
- Drive thru renovation possible
- Free standing pylon signage



Office Floor Plan





837 S Main Street Wildwood, FL 34785

Aerial with Amenities



Interior Photos

















Demographic and Income Profile

837 S Main St, Wildwood, Florida, 34785 Ring: 5 mile radius

Prepared by Esri

Latitude: 28.84947 Longitude: -82.04591

Summary		Census 201	.0	Census 202	20	2024		2029
Population		26,14	10	56,25	55	67,349		78,193
Households		12,85	56	29,77	74	35,304		41,043
Families		8,92	28	20,10)4	23,473		27,220
Average Household Size		2.0)2	1.8	37	1.89		1.89
Owner Occupied Housing Units		11,44	11	26,7	18	31,732		37,408
Renter Occupied Housing Units		1,4:	15	3,05	56	3,572		3,634
Median Age		63	.3	69	.8	70.4		71.3
Trends: 2024-2029 Annual Rate	•		Area			State		National
Population			3.03%			0.93%		0.38%
Households			3.06%			1.15%		0.64%
Families			3.01%			1.12%		0.56%
Owner HHs			3.35%			1.66%		0.97%
Median Household Income			1.55%			3.25%		2.95%
						2024		2029
Households by Income				Nui	mber	Percent	Number	Percent
<\$15,000				2	,026	5.7%	1,888	4.6%
\$15,000 - \$24,999				1	,397	4.0%	1,153	2.8%
\$25,000 - \$34,999				1	,210	3.4%	1,075	2.6%
\$35,000 - \$49,999				3	,010	8.5%	2,630	6.4%
\$50,000 - \$74,999					,523	18.5%	6,933	16.9%
\$75,000 - \$99,999					,059	25.7%	10,572	25.8%
\$100,000 - \$149,999					,384	18.1%	8,421	20.5%
\$150,000 - \$199,999					,478	7.0%	3,837	9.3%
\$200,000+					,218	9.1%	4,533	11.0%
,,					, -		,	
Median Household Income				\$82	,282		\$88,854	
Average Household Income				\$110			\$127,484	
Per Capita Income				\$57,766			\$66,592	
·	Ce	nsus 2010	Cei	nsus 2020		2024		2029
Population by Age	Number	Percent	Number	Percent	Number	Percent	Number	Percent
0 - 4	686	2.6%	672	1.2%	895	1.3%	1,082	1.4%
5 - 9	706	2.7%	797	1.4%	1,002	2 1.5%	1,146	1.5%
10 - 14	674	2.6%	866	1.5%	1,002	1.5%	1,197	1.5%
15 - 19	717	2.7%	793	1.4%	1,080	1.6%	1,184	1.5%
20 - 24	535	2.0%	759	1.3%	1,006	1.5%	1,217	1.6%
25 - 34	1,257	4.8%	1,621	2.9%	2,190	3.3%	2,712	3.5%
35 - 44	1,306	5.0%	1,837	3.3%	2,476	3.7%	3,054	3.9%
45 - 54	2,119	8.1%	2,606	4.6%	3,044	4.5%	3,485	4.5%
55 - 64	6,553	25.1%	8,641	15.4%	8,666	12.9%	8,006	10.2%
65 - 74	8,091	31.0%	23,441	41.7%	26,740		29,360	37.5%
75 - 84	2,788	10.7%	12,315	21.9%	16,732		22,123	28.3%
85+	708	2.7%	1,907	3.4%	2,515		3,629	4.6%
		nsus 2010		nsus 2020	_,	2024	2,122	2029
Race and Ethnicity	Number	Percent	Number	Percent	Number		Number	Percent
White Alone	23,086	88.3%	50,286	89.4%	59,399		67,709	86.6%
Black Alone	2,402	9.2%	2,598	4.6%	3,369		4,511	5.8%
American Indian Alone	66	0.3%	81	0.1%	114		146	0.2%
Asian Alone	170	0.7%	539	1.0%	792		1,036	1.3%
Pacific Islander Alone	7	0.0%	10	0.0%	9		1,030	0.0%
Some Other Race Alone	211	0.8%	550	1.0%	755		1,005	1.3%
Two or More Races	198	0.8%	2,191	3.9%	2,911		3,775	4.8%
I WO OF PIOTE NACES	150	0.070	۷,171	J.570	2,311	4.570	3,773	4.070
Hispanic Origin (Any Race)	937	3.6%	2,177	3.9%	2 1 5 0	4.7%	4,291	5.5%
mapanic Origin (Ally Race)	937	3.070	2,1//	3.970	3,158	4.770	4,271	3.3%

Data Note: Income is expressed in current dollars.

Source: Esri forecasts for 2024 and 2029. U.S. Census Bureau 2020 decennial Census in 2020 geographies.

Demographics



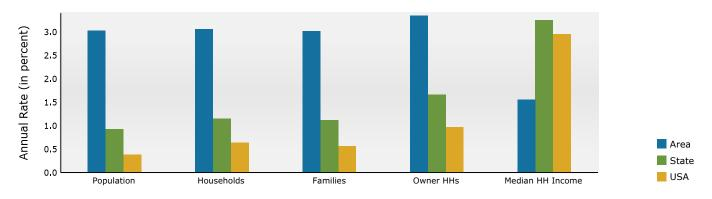
Demographic and Income Profile

837 S Main St, Wildwood, Florida, 34785 Ring: 5 mile radius

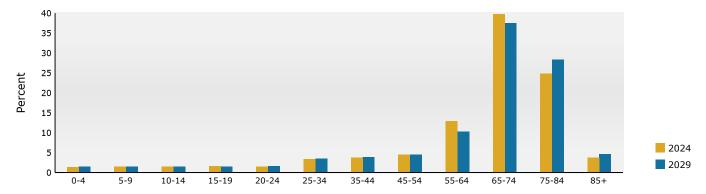
Prepared by Esri Latitude: 28.84947

Longitude: -82.04591

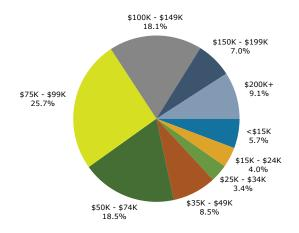
Trends 2024-2029



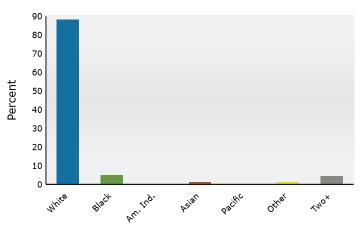
Population by Age



2024 Household Income



2024 Population by Race



2024 Percent Hispanic Origin: 4.7%

Source: Esri forecasts for 2024 and 2029. U.S. Census Bureau 2020 decennial Census in 2020 geographies.

Medical Expenditures



Medical Expenditures

837 S Main St, Wildwood, Florida, 34785 Ring: 5 mile radius

Prepared by Esri Latitude: 28.84947 Longitude: -82.04591

			Longitude: 02.04371
Demographic Summary		2024	2029
Population		67,349	78,193
Households		35,304	41,043
Families		23,473	27,220
Median Household Income		\$82,282	\$88,854
Males per 100 Females		90.5	91.6
Population by Age			
Population <5 Years		1.3%	1.4%
Population 65+ Years		68.3%	70.5%
Median Age		70.4	71.3
	Spending Potential	Average Amount	
	Index	Spent	Total
Health Care	110	\$8,422.54	\$297,349,345
Medical Care	110	\$2,963.37	\$104,618,861
Physician Services	106	\$349.54	\$12,340,056
Dental Services	111	\$554.86	\$19,588,858
Eyecare Services	127	\$119.24	\$4,209,737
Lab Tests, X-rays	90	\$78.14	\$2,758,751
Hospital Room and Hospital Services	94	\$263.67	\$9,308,735
Convalescent or Nursing Home Care	143	\$63.47	\$2,240,732
Other Medical Services (1)	97	\$199.87	\$7,056,281
Nonprescription Drugs	118	\$208.93	\$7,376,196
Prescription Drugs	106	\$436.80	\$15,420,888
Nonprescription Vitamins	120	\$193.65	\$6,836,733
Medicare Prescription Drug Premium	152	\$200.30	\$7,071,509
Eyeglasses and Contact Lenses	97	\$122.03	\$4,308,260
Hearing Aids	137	\$48.40	\$1,708,631
Medical Equipment for General Use	117	\$11.67	\$411,900
Other Medical Supplies/Equipment (2)	121	\$112.78	\$3,981,594
Health Insurance	109	\$5,459.17	\$192,730,485
Blue Cross/Blue Shield	88	\$1,195.51	\$42,206,377
Fee for Service Health Plan	96	\$944.18	\$33,333,476
HMO	86	\$646.38	\$22,819,921
Medicare Payments	145	\$1,654.20	\$58,399,738
Long Term Care Insurance	147	\$99.19	\$3,501,757
Dental Care Insurance	99	\$178.79	\$6,312,165
Vision Care Insurance	92	\$41.06	\$1,449,518
Prescription Drug Insurance	123	\$9.30	\$328,424
Other Single Service Insurance (3)	118	\$18.26	\$644,494
Medicaid Premiums	71	\$8.06	\$284,569
Tricare/Military Premiums	110	\$12.87	\$454,380
Children's Health Ins Program Premiums	72	\$0.73	\$25,673

Data Note: The Spending Potential Index (SPI) is household-based, and represents the amount spent for a product or service relative to a national average of 100. Detail may not sum to totals due to rounding.

⁽¹⁾ Other Medical Services includes Services by Medical Professionals other than Physicians, Outpatient Hospital Care, Blood Donation, and Ambulance, Dialysis, Emergency Room, Oxygen or Rescue Services.

⁽²⁾ Other Medical Supplies/Equipment includes Topicals, Dressings, Supportive and Convalescent Medical Equipment, Rental of Medical Equipment for General Use, and Rental of Supportive and Convalescent Medical Equipment.

⁽³⁾ Other Single Service Insurance Other Single Service Insurance includes health insurance coverage that provides for only one type of service, other than dental care, vision care, prescriptions, and long-term care.

Source: Esri forecasts for 2024 and 2029; Consumer Spending data are derived from the 2021 and 2022 Consumer Expenditure Surveys, Bureau of Labor Statistics.

Traffic Count Map

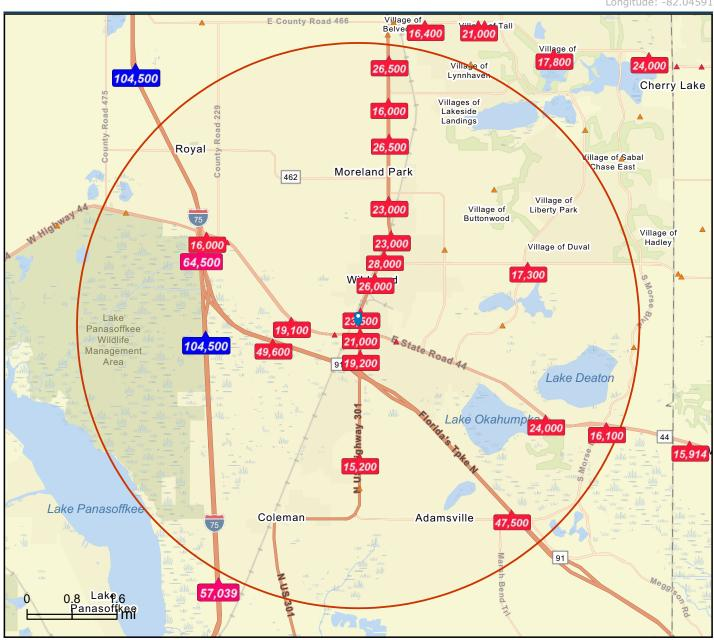


Traffic Count Map

837 S Main St, Wildwood, Florida, 34785 Rings: 5 mile radii

Prepared by Esri

Latitude: 28.84947 Longitude: -82.04591



DISCLAIMER AKIN REALTY COMPANY. Although information has been obtained from sources deemed reliable, neither Owner nor ARC makes any guarantees, warranties, or representations, express or implied, as to the completeness or accuracy as to the information contained herein. Any projections, opinions, assumptions, or estimates used are for example only. There may be differences between projected and actual results, and those differences may be material. The Property may be withdrawn without notice. Neither Owner nor ARC accepts any liability for any loss or damage suffered by any party resulting from reliance on this information.