

## PROPERTY DESCRIPTION

With 70,732 SF of building space and 52,500 SF in lot size, 5215 N 2nd St is an expansive property offering an excellent opportunity for redevelopment or a new development site. Strategically located in the center of a manufacturing hub, this property is likewise a prime spot for industrial users looking for plenty of space at a very attractive basis. The property has an ample amount of dock & drive-in doors.

\*\*Reach out for more information\*\*

## **PROPERTY HIGHLIGHTS**

- Located in Enhanced Enterprise Zone and Opportunity Zone
- 70,732 SF of Building Space
- 52,500 SF in Lot Size
- Excellent Development Opportunity
- Prime Spot for Industrial Users
- Multiple Dock & Drive-in Doors
- Center of Manufacturing Hub

## **OFFERING SUMMARY**

Sale Price:	\$280,000
Price Per SF	\$3.96
Number of Units:	1
Lot Size:	52,500 SF
Building Size:	70,732 SF

DEMOGRAPHICS	1 MILE	3 MILES	5 MILES
Total Households	1,137	20,516	89,359
Total Population	2,661	47,337	192,045
Average HH Income	\$46,445	\$46,901	\$59,908




BEN GRUENDER 314.931.0635


ADDITIONAL PHOTOS 5215 N 2ND ST













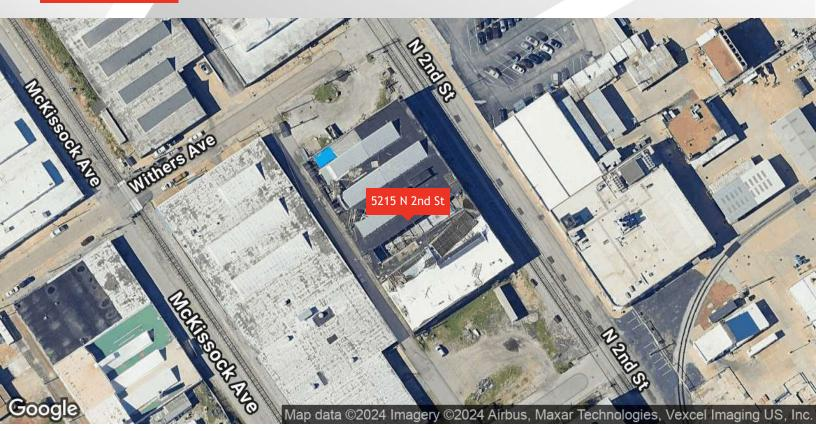


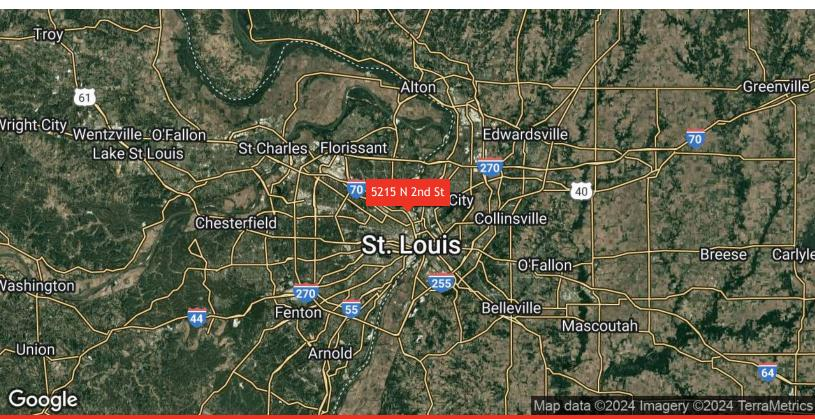
1000 S NEWSTEAD AVENUE | ST. LOUIS, MO 63110 SALIENTREALTYGROUP.COM

BEN GRUENDER 314.931.0635

BGRUENDER@SALIENTREALTYGROUP.COM

LOCATION MAP 5215 N 2ND ST



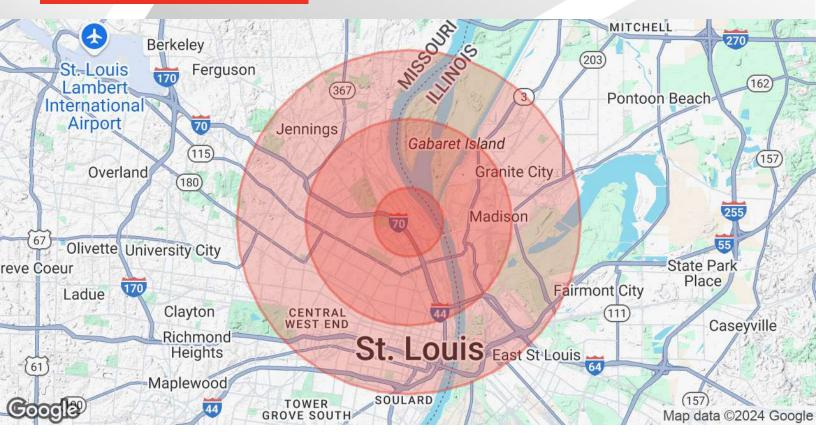




SALIENTREALTYGROUP.COM

BEN GRUENDER **314.931.0635** 

BGRUENDER@SALIENTREALTYGROUP.COM ASSOCIATE



POPULATION	1 MILE	3 MILES	5 MILES
Total Population	2,661	47,337	192,045
Average Age	43	41	39
Average Age (Male)	41	39	38
Average Age (Female)	44	42	40
HOUSEHOLDS & INCOME	1 MILE	3 MILES	5 MILES
			5 MILLS
Total Households	1,137	20,516	89,359
Total Households # of Persons per HH			
	1,137	20,516	89,359

Demographics data derived from AlphaMap



SALIENTREALTYGROUP.COM

BEN GRUENDER 314.931.0635

BGRUENDER@SALIENTREALTYGROUP.COM
ASSOCIATE