

39 AC KANKAKEE STREET MANHATTAN FARM

S Kankakee Street Manhattan IL 60442

For more information contact:

Mark Goodwin 1-815-741-2226 mgoodwin@bigfarms.com

Goodwin & Associates Real Estate, LLC is an AGENT of the SELLERS.





County: Will
Township: Manhattan
Gross Land Area: 39.00

Property Type: Agricultural Farmland
Possible Uses: Agricultural Production

 Total Investment:
 \$1,365,000.00

 Unit Price:
 \$35,000 per Acre

Productivity Index (PI): 123.4

Buildings: No Buildings

Zoning: A-1, Agriculture



Near the Manhattan power plant, this 39 acres of vacant farmland has industrial development potential. It has, frontage on S Kankakee Street, a Soil PI of 123.1, and nearly 37 tillable acres, this property would be great for continued agriculture production or possible industrial development.



39 AC Kankakee Street Manhattan Farm

S Kankakee Street Manhattan IL 60442

www.bigfarms.com

LISTING DETAILS

GENERAL INFORMATION

Listing Name: 39 AC Kankakee Street Manhattan Farm

Tax ID Number/APN: 14-12-26-300-007-0000

Possible Uses: Currently being used for Agricultural Production, with potential for industrial development use. It is

close to the Manhattan power plant south of town.

Zoning: A-1, Agriculture

AREA & LOCATION

School District: Peotone Unit School District 207U

Location Description: This property is located southeast of Manhattan, IL on the east side of S Kankakee Street between

W Bruns Road and W Pauling Road.

Site Description: This parcel is mostly flat, square-shaped parcel with a residential lot on the east property line. The

parcel boarders other farmland parcels on three sides with frontage on S Kankakee Street on the

fourth.

Side of Street: The parcel is located on the east side of S Kankakee Street.

Road Type: Asphalt/Blackup

Legal Description: PART OF THE NW1/4 SW1/4; PART OF THE NE1/4 SW1/4 OF SECTION 26, TOWNSHIP 34

NORTH, 11 EAST, WILL COUNTY, ILLINOIS

Property Visibility: This property is visible from S Kankakee Street.

Largest Nearby Street: S Kankakee Street.

Transportation: Manhattan Metra Station is located 4.7 miles northwest.

Joliet Metra/Amtrak Station is located 13.3 miles to the northwest. Chicago Midway Airport is located 38.3 miles to the northeast. Chicago O'Hare Airport is located 50.6 miles to the north.

LAND RELATED

Lot Frontage (Feet): The parcel has approximately 1,577 feet of frontage on S Kankakee Street.

Tillable Acres: The parcel has approximately 37.1 tillable acres.

Buildings: No buildings.

Zoning Description: Currently zoned A-1, Agriculture.

Flood Plain or Wetlands: Please see included Wetland and FEMA Maps provided by Surety Maps.

Topography: Please see included topographical maps provided by Surety Maps.

Soil Type: 65.0% Elliot silt loam (146B)

21.3% Ashkum silty clay loam (232A) 9.3% Elliot silty clay loam (146B2)

Please see included Soil Map provided by Surety Maps.

FINANCIALS

Finance Data Year: 2022 Taxes, Paid 2023

Real Estate Taxes: \$1,011.32

Investment Amount: \$1,365,000.00 or \$35,000 per acre

LOCATION

Address: S Kankakee Street, Manhattan, IL 60442

County: Will County





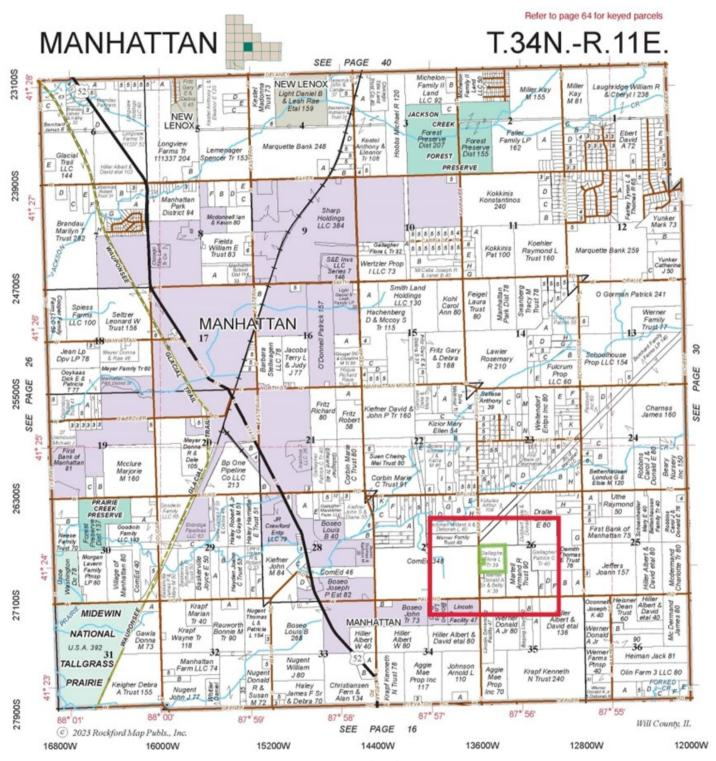
PROPERTY MAP





www.bigfarms.com

PLAT MAP

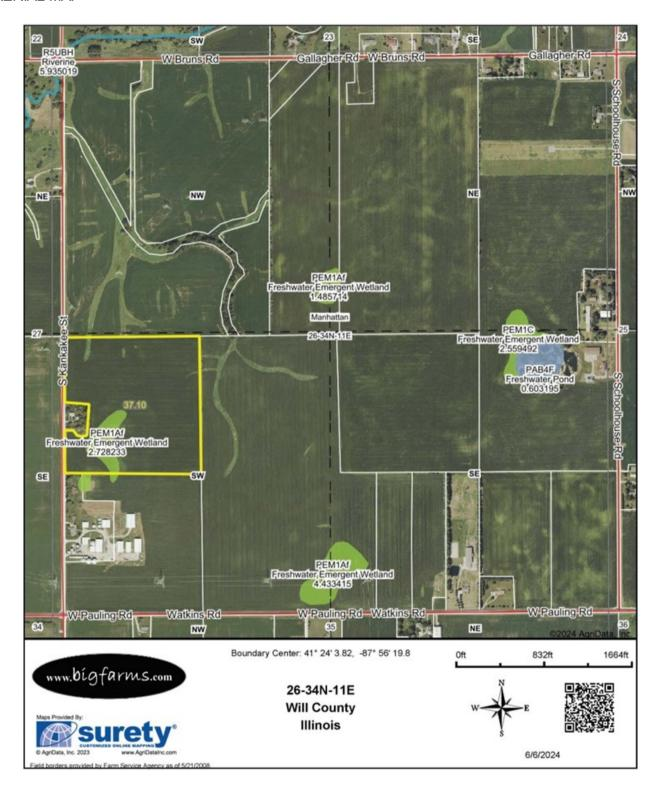


Plat Map reprinted with permission of Rockford Map Publishers, Inc.





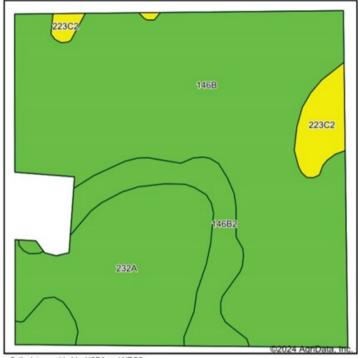
FSA AERIAL MAP







SOIL MAP






State: Illinois Will County:

Location: 26-34N-11E Manhattan Township: Acres: 37.1

Date: 6/6/2024







Soils data	a provided by USDA and NRCS.								
Area Syn	nbol: IL197, Soil Area Version: 18								
Code	Soil Description	Acres	Percent of field	II. State Productivity Index Legend	Corn Bu/A	Soybeans Bu/A	Crop productivity index for optimum management		
**146B	Elliott silt loam, 2 to 4 percent slopes	24.08	65.0%		**166	**54	**124		
**232A	Ashkum silty clay loam, 0 to 2 percent slopes	7.92	21.3%		**170	**56	**127		
**146B2	Elliott silty clay loam, 2 to 4 percent slopes, eroded	3.45	9.3%		**158	**51	**118		
**223C2	Varna silt loam, 4 to 6 percent slopes, eroded	1.65	4.4%		**149	**47	**108		
Weighted Average						53.8	123.4		

Table: Optimum Crop Productivity Ratings for Illinois Soil EFOTG are sourced from Bulletin 811 calculated Map Unit Base Yield Indices, and adjusted (Adj) for slope, erosion, flooding, and surface texture. Publication Date: 02-08-2023

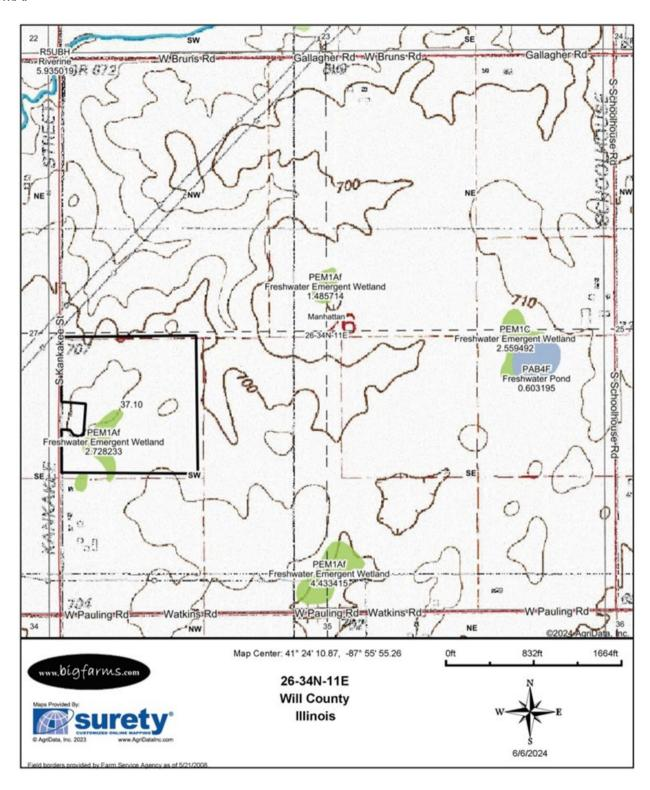
Crop yields and productivity (B811 EFOTG) are maintained at the following USDA web site: 2023 Illinois Soil Productivity and Yield Indices: https://efotg.sc.egov.usda.gov/#/state/IL/documents/section=2&folder=52809

** Base indexes from Bulletin 811 adjusted for slope, erosion, flooding, and surface texture according to the II. Soils EFOTG



www.bigfarms.com

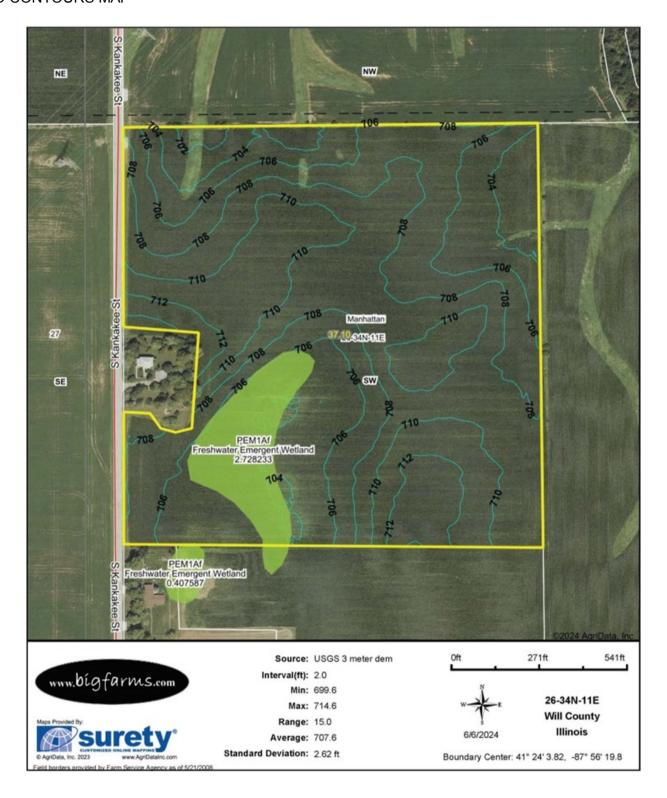
TOPO MAP







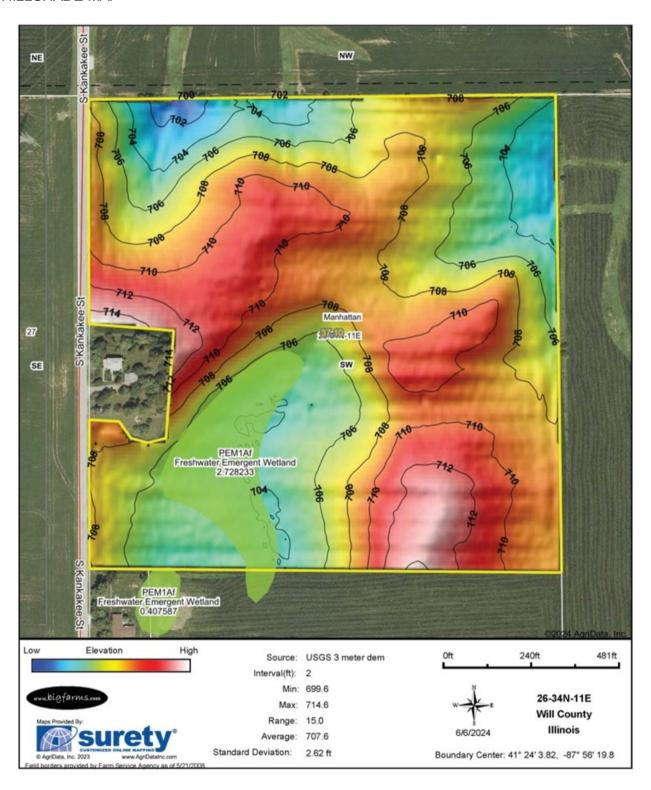
TOPO CONTOURS MAP







TOPO HILLSHADE MAP







WETLAND MAP

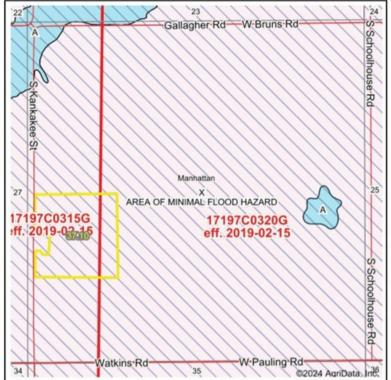


Data Source: National Wetlands Inventory website. U.S. Dol, Fish and Wildlife Service, Washington, D.C. http://www.fws.gov/wetlands/





FEMA MAP





 Map Center:
 41° 24′ 10.87, -87° 55′ 55.26

 State:
 IL
 Acres:
 37.1

 County:
 Will
 Date:
 6/6/2024

Location: 26-34N-11E Township: Manhattan





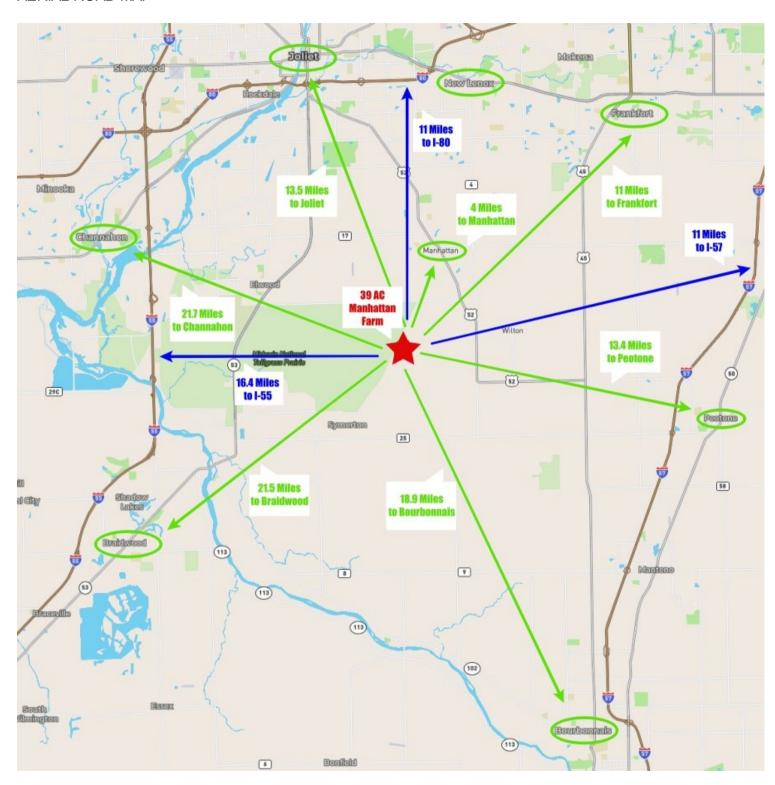


Name		Number	County		NFIP Participation	Acres	Percent
WILL COUNTY 1		170695	Will		Regular	37.10	100%
	37.10	100%					
Map Change Da			Date		Case No.	Acres	Percent
No						0	0%
Zone	SubType			Description			Percent
X	AREA OF MINIMAL FLOOR	HAZARD		Outside 500-year Floodplain			100%
					Tota	37.10	100%
Panel		Effective Date	Effective Date			Percent	
17197C031		2/15/2019	2/15/2019			77.6%	
17197C032	0G		2/15/2019	2/15/2019			22.4%
					Total	37.10	100%



www.bigfarms.com

AERIAL ROAD MAP







MARK GOODWIN PROFESSIONAL BIOGRAPHY

Goodwin & Associates Real Estate, LLC is an experienced Illinois land brokerage firm located in Shorewood, Illinois. We specialize in vacant land sales including farmland and commercial/residential development land. Managing Illinois Land Broker and owner, Mark Goodwin, has extensive background in both agriculture and Real Estate, which provides him the knowledge to effectively negotiate and close transactions.

Since 1996, Mark Goodwin has successfully provided brokerage services to landowners throughout the Midwest earning him the title of Accredited Land Consultant, (ALC) designated by the Realtors Land Institute. Throughout his life experiences Mark has acquired a unique background of understanding both the agricultural side of land sales as well as the development side and has made numerous valuable contacts with land owners, brokers and developers. Mark was awarded Illinois Land Broker of the Year in 2011 by the Illinois RLI Chapter.



AGENCY DISCLOSURE

Goodwin & Associates Real Estate, LLC has previously entered into an agreement with a client to provide certain real estate Illinois brokerage services through a Broker Associate who acts as that client's designated agent. As a result, **Broker Associate will not be acting as your agent but as agent of the seller**.

DISCLAIMER

These materials were prepared by Goodwin & Associates Real Estate, LLC, and contain selected information pertaining to the Property, and do not purport to be all-inclusive or to contain all of the information which prospective investors or users may desire. Additional information and an opportunity to inspect the Property will be made available upon request. Neither the Owner nor Goodwin & Associates Real Estate, LLC, nor any of their respective directors, officers, employees, shareholders or affiliates have made any representation or warranty, express or implied, as to the accuracy or completeness of this Presentation of any of its contents, and no legal commitment or obligation shall arise by reason of the Presentation or its contents. While we obtained the information above from sources we believe to be reliable, we have not verified the occupancy and make no guaranty, warranty or representation about it. It is submitted subject to the possibility of errors, corrections, change of price, or withdrawal without notice. If we have included projections, opinions, assumptions, or estimates they are for the purpose of example only, and may not represent current or future performance of the property. You, your tax, and legal advisers should conduct your own investigations of the property and the transaction.

