

# ISIS RESTAURANT & MUSIC HALL



743 HAYWOOD ROAD, ASHEVILLE, NC 28806

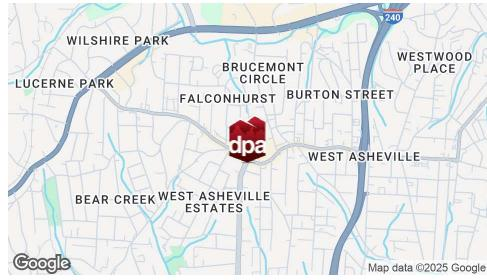
Presented By

SCOTT RAINES, CCIM 828.548.0090 Scott.Raines@deweypa.com **DEWEY PROPERTY ADVISORS** 

1 Page Avenue Asheville, NC 28801 828.548.0090 deweypa.com

### **EXECUTIVE SUMMARY**





### **OFFERING SUMMARY**

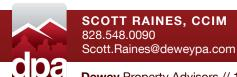
Sale Price: \$2,799,999 7.937 SF Building Size: Lot Size: 0.18 Acres Price / SF: \$352.78 Year Built: 1930 HR-1:CORE Zoning: Market: Asheville Submarket: West Asheville

### **PROPERTY OVERVIEW**

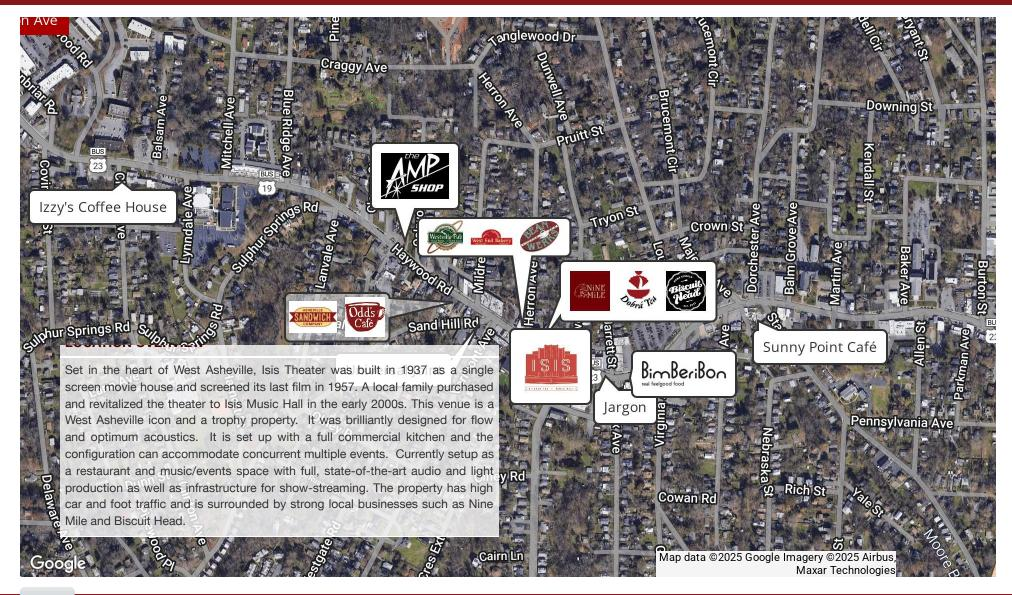
The classic Isis Theater is located on Haywood Road in the heart of West Asheville. The updated venue was brilliantly designed for flow and optimum acoustics. It is set up with a full commercial kitchen and the configuration can accommodate concurrent multiple events. Currently setup as a restaurant and music/events space with full, state-of-the-art audio and light production as well as infrastructure for show-streaming. 7,937 SF heated space and 1,224 SF patio.

### **PROPERTY HIGHLIGHTS**

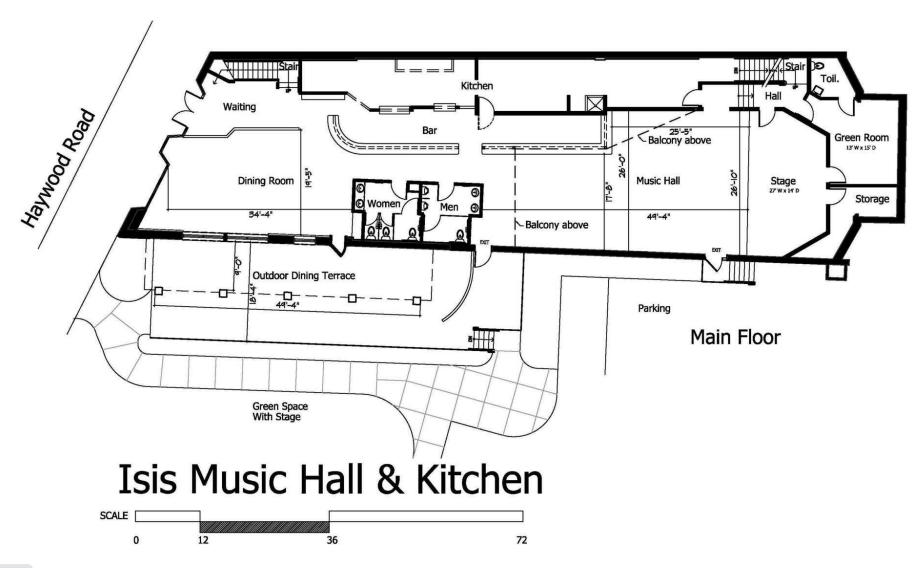
- · Turn-key restaurant, fully-equipped
- Occupancy: 494
- Three bars (2 main floor and 1 upstairs)
- 30 beer taps (24 main floor and 6 upstairs)
- · Glycol chilled system



### ISIS MAP

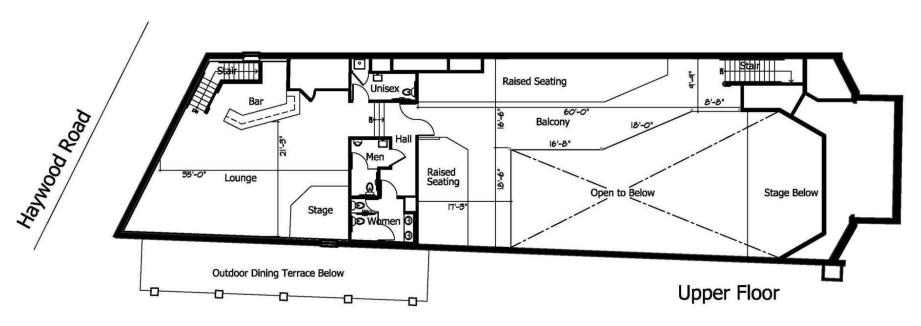


## FLOOR PLAN - MAIN LEVEL

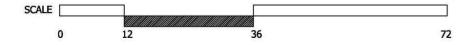




## FLOOR PLAN - UPPER LEVEL



## Isis Music Hall & Kitchen



## **RESTAURANT**







## GROUND FLOOR BAR NEXT TO STAGE AREA










## CONNECTED OUTDOOR SPACE









## **MEZZANINE**









SCOTT RAINES, CCIM 828.548.0090 Scott.Raines@deweypa.com

### UPSTAIRS RESTAURANT AND BAR SPACE









## KITCHEN











## KITCHEN AND STORAGE









## RESTROOMS









### **DEMOGRAPHICS MAP & REPORT**

POPULATION	0.25 MILES	0.5 MILES	1 MILE
Total Population	813	2,715	9,529
Average Age	40.3	39.5	37.5
Average Age (Male)	39.6	38.4	36.0
Average Age (Female)	40.8	40.2	39.2
HOUSEHOLDS & INCOME	0.25 MILES	0.5 MILES	1 MILE
Total Households	409	1,347	4,579
# of Persons per HH	2.0	2.0	2.1
Average HH Income	\$69,512	\$70,868	\$73,587
Average House Value	\$702,985	\$437,741	\$406,191

WILSHIRE PARK WESTWOOD BRUCEMONT CIRCLE LUCERNE PARK FALCONHURST BURTON STREET WEST ASHEVILLE BEAR CREEK WEST ASHEVILLE ESTATES PISGAH VIEW MORNINGSIDE PARK Amboy Rd (191)

2020 American Community Survey (ACS)

Map data ©2025 Google