

118 ACRE WEST ROLLO FARM

Suydam Rd. **Rollo IL 60518**

For more information contact:

Mark Goodwin 1-815-741-2226 mgoodwin@bigfarms.com

Goodwin & Associates Real Estate, LLC is an AGENT of the SELLERS.



| County: | DeKalb |
|--------------------------|--------------------|
| Township: | Paw Paw |
| Gross Land Area: | 118 Acres |
| Property Type: | Vacant Farm Lan |
| Possible Uses: | Agricultural Produ |
| Total Investment: | \$1,298,000.00 |
| Unit Price: | \$11,000.00 per A |
| Productivity Index (PI): | 129.3 |
| Buildings: | No Buildings |
| Zoning: | Agriculture |

ıd uction Acre





This 118 acre farm located in DeKalb County 29 miles south and west of the city of DeKalb, IL., has a PI Index of 129.3 on 108 tillable acres. Excellent yield history and solid soil fertility tests. Details in this brochure. Tile and waterway improvements done in past eight years.

The city of Earlville is 6.8 miles south and the city of Rollo is 1.5 miles west of the farm. The DeKalb Taylor Regional Airport (KDKP) is 26.8 miles to the north and the Rochelle Municipal Airport (RPJ) is 26 miles to the northwest. This property is 5.1 miles south of the Shabbona Lake State Park.

The city of Dekalb, with a population of 43,682, is 55 miles west of Chicago in north central Illinois. DeKalb's economy is based on agriculture (notably hybrid seed corn, as well as soybeans, hogs, and cattle) and manufacturing, including tractors, agricultural storage units, packaging, and wire harnesses. The city is also, home to Illinois' second largest university, Northern Illinois University.



LISTING DETAILS



| GENERAL INFORMATION | | | | | | |
|--------------------------|---|--|--|--|--|--|
| Listing Name: | 118 Acre West Rollo Farm | | | | | |
| Tax ID Number/APN: | 16-23-100-003 The west 118 acres of this Tax ID#. | | | | | |
| Possible Uses: | This property is currently used for agriculture production of corn and soybeans. | | | | | |
| Zoning: | Agriculture | | | | | |
| AREA & LOCATION | | | | | | |
| School District: | Indian Creek Elementary School PK-4 Indian Creek Middle School 5-8 Indian Creek High School 9-12 Waterman Elementary K-5 | | | | | |
| Location Description: | This 118 acre farm located in Paw Paw Township, DeKalb County, IL is 29 miles south and west of the city of DeKalb. The farm has a PI Index of 129.3 on 118 tillable acres. The city of Earlville is 6.8 miles south and the city of Rollo is 1.5 miles west of the farm. | | | | | |
| | The DeKalb Taylor Regional Airport (KDKP) is 26.8 miles to the north and the Rochelle Municipal Airport (RPJ) is 26 miles to the northwest. This property is 6 miles south of the Shabbona Lake State Park. | | | | | |
| | DeKalb's economy is based on agriculture (notably hybrid seed corn, as well as soybeans, hogs, and cattle) and manufacturing, including tractors, agricultural storage units, packaging, and wire harnesses. The city is also, home to Illinois' second largest university, Northern Illinois University. | | | | | |
| Site Description: | Level farm land located on the west side of Suydam Rd. that has Indian Creek running through the west section of the property. New tile added in 2012 to correct specific areas of the farm. Waterway improvements completed in 2014 & 2017. | | | | | |
| Side of Street: | This property sits on the west of Suydam Rd. | | | | | |
| Highway Access: | I-39 is located 10.5 miles to the west and US 34 is 7 miles to the south through Earlville. | | | | | |
| Road Type: | The road is asphalt black top construction. | | | | | |
| Property Visibility: | The west part of the property has 1.3 miles of frontage along Suydam Rd. | | | | | |
| Largest Nearby Street: | US 34 is 7 miles to the south of the property and I-39 is located 10 miles to the west. | | | | | |
| Transportation: | There is a Greyhound bus stop in DeKalb as well as Dekalb Taylor Municipal Airport. The Rochelle Municipal Airport is in the city of Rochelle. | | | | | |
| LAND RELATED | | | | | | |
| Yield History: | Seven year average yield history is 214 bushels/Ac Corn & 63 bushels/Ac Soybeans. High corn yield was 241 bu/ac in 2017. High soybean yield was 67 bu/ac in 2018. The 2019 corn yield was 195 bu/ac. | | | | | |
| Tillable Acres: | There are 108 tillable acres on this property. | | | | | |
| Lot Depth: | The 118 acre parcel is 4300 feet from north to south and 1600 feet (in the longest area) from east to west. | | | | | |
| Buildings: | There are no buildings on this property. | | | | | |
| Flood Plain or Wetlands: | There is an area on the west side of Suydam Rd. that has FEMA Zone A flood zone on it. See the FEMA Zone page in the brochure. | | | | | |
| Topography: | There is a gentle flow to the property which is relatively flat. See the Topography Contours Map included in the Brochure. | | | | | |
| FSA Data: | 108.8 Tillable acres PLC Corn Yield 156 bushels per acre PLC Soybean Yield 51 bushels per acre. Base acres have not been determined | | | | | |
| Soil Type: | Wingate Silt Loam (348B) Otter Silt Loam (3076A) | | | | | |



Soil Fertility:

Available Utilities:

FINANCIALS Finance Data Year: Real Estate Taxes: Investment Amount:

LOCATION Address: County:

Elpaso Silty Clay Loam (356A) Flanagan Silt Loam (154A) Soil fertility averages are: 57 P2 280 K1 3.5 OM 6.7 PH 16.2 CEC Electric is available next to the property.

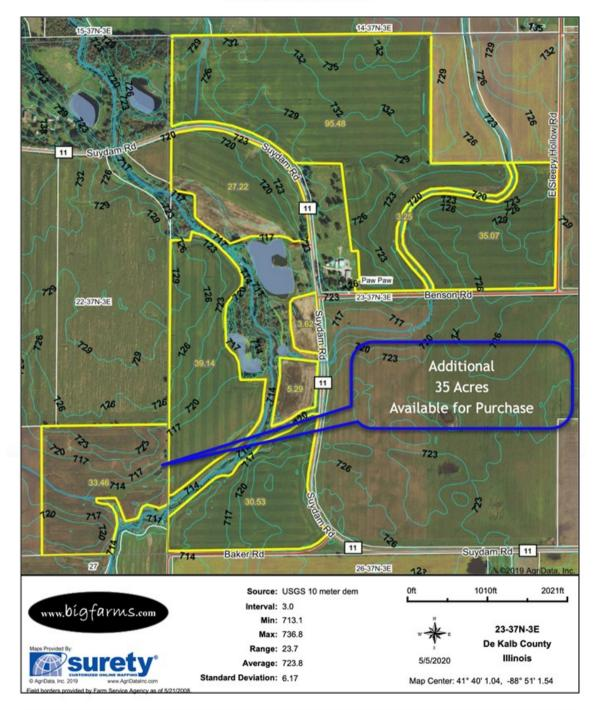
2022 taxes in 2023 2022 taxes paid in 2023 was \$11,153.52 or \$43.06 per acre. The investment amount for this farm is \$1,298,000.00 or \$11,000.00 per acre.

Benson Rd. and Suydam Rd, Earlville, IL 60518 DeKalb





CONTOURS MAP 258 ACRE ROLLO FARM WITH ADDITIONAL 35 ACRE PARCEL PAW PAW TOWNSHIP, DEKALB COUNTY, IL



Topography Contours



SOIL MAP OF 258 ACRE ROLLO FARM WITH ADDITIONAL 35 ACRE PARCEL PAW PAW TOWNSHIP, DEKALB COUNTY, IL

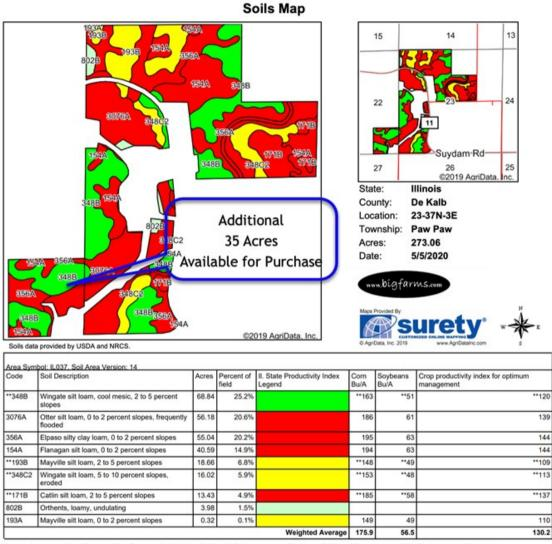


Table: Optimum Crop Productivity Ratings for Illinois Soil by K.R. Olson and J.M. Lang, Office of Research, ACES, University of Illinois at Champaign-Urbana. Version: 1/2/2012 Amended Table S2 B811 Crop yields and productivity indices for optimum management (B811) are maintained at the following NRES web site: <u>http://soilproductivity.nres.illinois.edu/</u> * Indexes adjusted for solpe and erosion according to Bulletin 811 Table S3 *c: Using Capabilities Class Dominant Condition Aggregation Method

Soils data provided by USDA and NRCS. Soils data provided by University of Illinois at Champaign-Urbana.





AERIAL MAP 258 ACRE ROLLO FARM WITH AN ADDITIONAL 35 ACRE PARCEL





Mark Goodwin Phone: 815-741-2226 mgoodwin@bigfarms.com

Page 6 of 19



CROP LAND PHOTO 258 ACRE ROLLO FARM SUYDAM RD, PAW PAW TOWNSHIP, DEKALB COUNTY







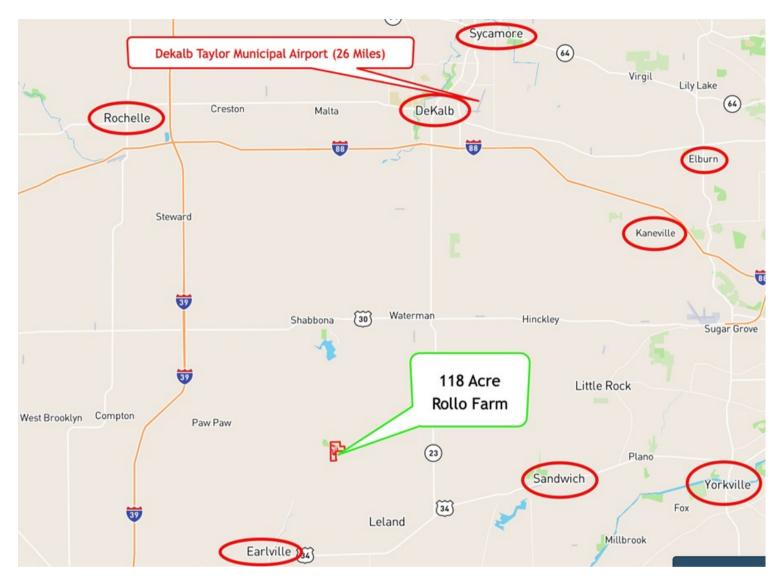
SUYDAM ROAD LAND PHOTO 118 ACRE ROLLO FARM PAW PAW TOWNSHIP, DEKALB COUNTY







ROAD MAP 118 ACRE ROLLO FARM PAW PAW TOWNSHIP, DEKALB COUNTY, IL





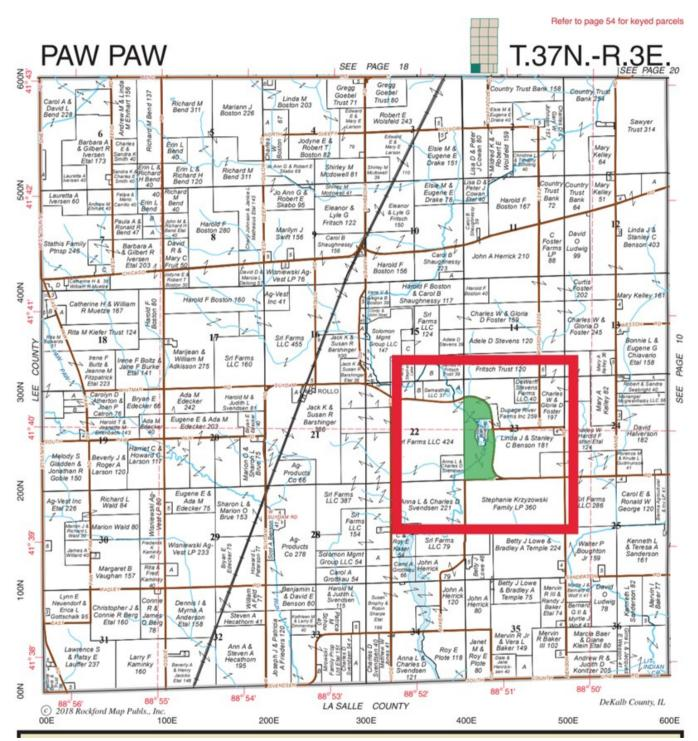


AREA MAP 118 ACRE ROLLO FARM PAW PAW TOWNSHIP, DEKALB COUNTY, IL





PLAT MAP 118 ACRE ROLLO FARM PAW PAW TOWNSHIP, DEKALB COUNTY, IL



Plat Map reprinted with permission of Rockford Map Publishers, Inc.



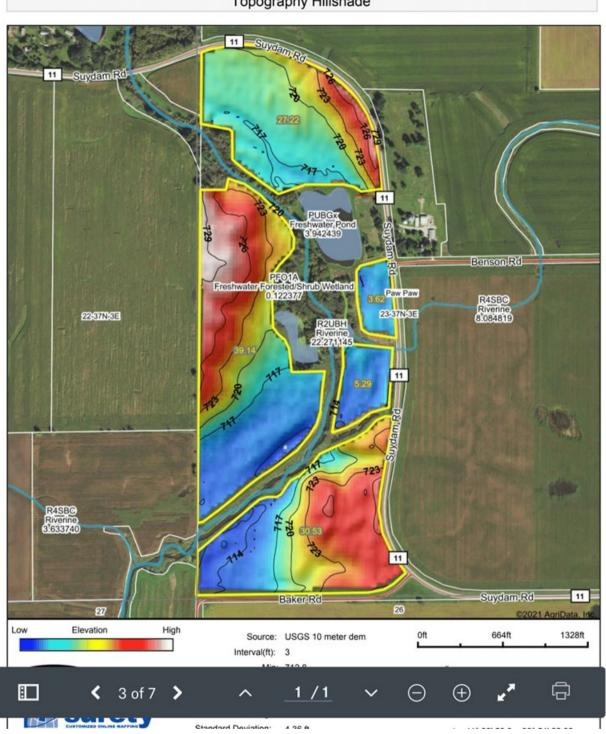


AERIAL MAP 118 ACRE ROLLO FARM PAW PAW TOWNSHIP, DEKALB COUNTY, IL





HILLSHADE MAP 118 ACRE ROLLO FARM PAW PAW TOWNSHIP, DEKALB COUNTY, IL

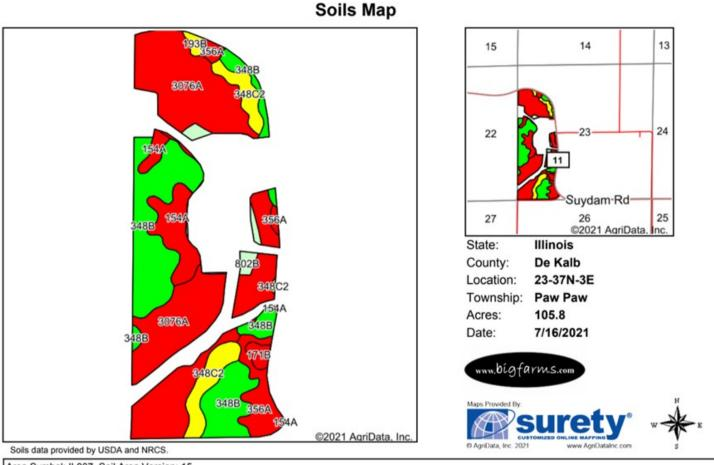


Topography Hillshade



Mark Goodwin Phone: 815-741-2226 mgoodwin@bigfarms.com www.bigfarms.com

SOIL MAP 118 ACRE ROLLO FARM PAW PAW TOWNSHIP, DEKALB COUNTY, IL



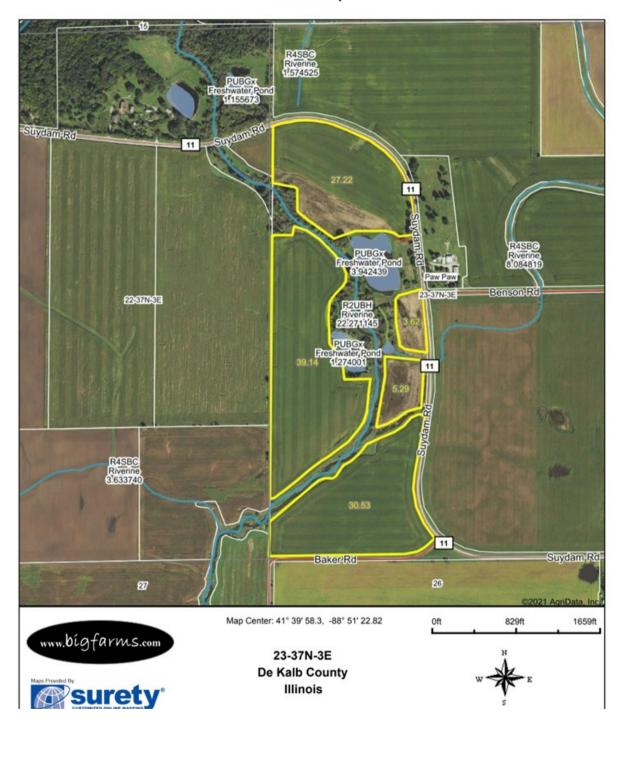
| Area Sym | nbol: IL037, Soil Area Version: 15 | | | | | | |
|------------------|---|-------|---------------------|--|--------------|---------------|---|
| Code | Soil Description | Acres | Percent of field | II. State Productivity Index Legend | Corn Bu/A | Soybeans Bu/A | Crop productivity index for optimum management |
| 3076A | Otter silt loam, 0 to 2 percent slopes, frequently flooded | 49.57 | 46.9% | | 186 | 61 | 139 |
| **348B | Wingate silt loam, cool mesic, 2 to 5 percent slopes | 28.87 | 27.3% | | **163 | **51 | **120 |
| **348C2 | Wingate silt loam, 5 to 10 percent slopes, eroded | 8.10 | 7.7% | | **153 | **48 | **113 |
| 154A | Flanagan silt loam, 0 to 2 percent slopes | 8.04 | 7.6% | | 194 | 63 | 144 |
| 356A | Elpaso silty clay loam, 0 to 2 percent slopes | 6.95 | 6.6% | | 195 | 63 | 144 |
| 802B | Orthents, loamy, undulating | 2.25 | 2.1% | | | | |
| **171B | Catlin silt loam, 2 to 5 percent slopes | 1.25 | 1.2% | | **185 | **58 | **137 |
| **193B | Mayville silt loam, 2 to 5 percent slopes | 0.77 | 0.7% | | **148 | **49 | **109 |
| Weighted Average | | | | 174.1 | 56.1 | 129.3 | |

Table: Optimum Crop Productivity Ratings for Illinois Soil by K.R. Olson and J.M. Lang, Office of Research, ACES, University of Illinois at Champaign-Urbana. Version: 1/2/2012 Amended Table S2 B811





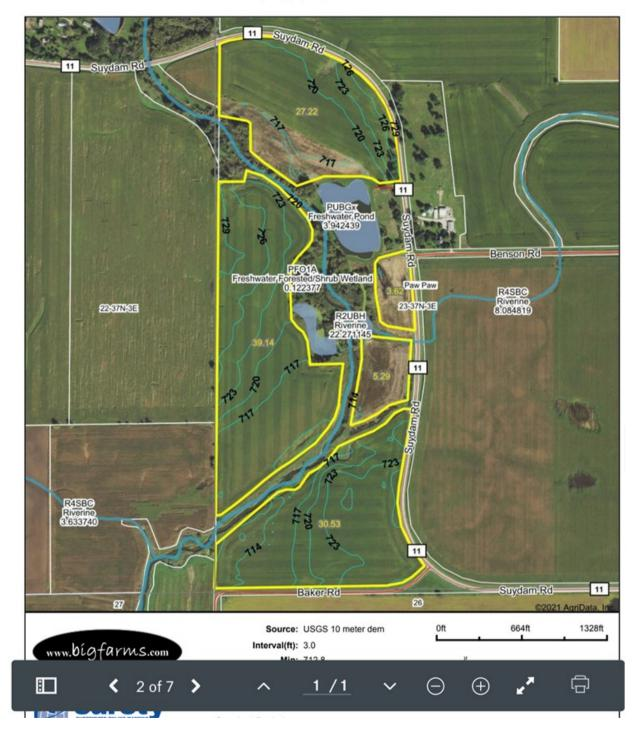
FSA MAP 118 ACRE ROLLO FARM PAW PAW TOWNSHIP, DEKALB COUNTY, IL



Aerial Map





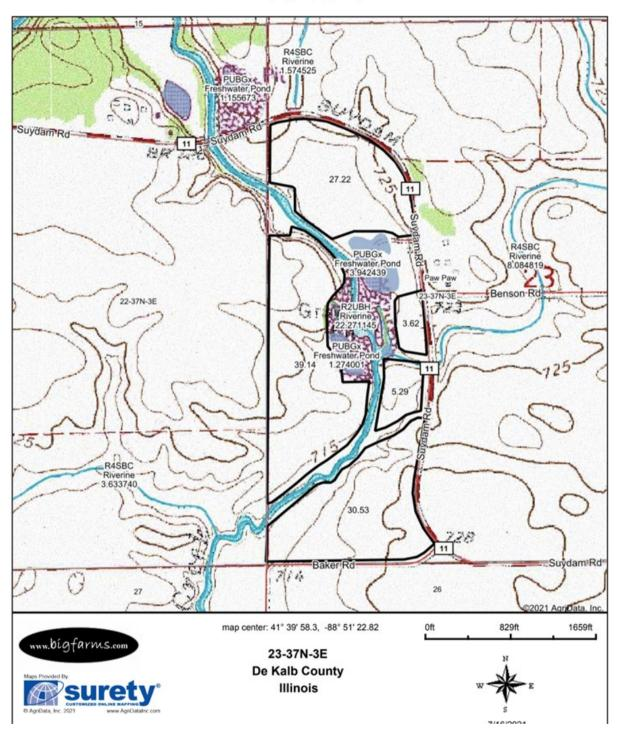


Topography Contours



Mark Goodwin Phone: 815-741-2226 mgoodwin@bigfarms.com www.bigfarms.com

TOPOGRAPHY MAP 118 ACRE ROLLO FARM PAW PAW TOWNSHIP, DEKALB COUNTY, IL



Topography Map



FEMA REPORT 118 ACRE ROLLO FARM PAW PAW TOWNSHIP, DEKALB COUNTY, IL

14 15 Rd E Sleepy Hol Suydam Rd 11 11 212 Suydam: Rd Pau Pa Benson Rd 11 17037C0450E eff. 2009-01-02 Map Center: 41° 40' 0.11, -88° 51' 26.37 Acres: 118 State: IL. County: De Kalb Date: 7/26/2021 23-37N-3E Location: Township: Paw Paw Suydam www.bigfarms. Baker Rd 26 02024 AariData. Inc. 27 NFIP Participation County Name Number Acres Percent 170808 DEKALB COUNTY De Kalb Regular 118 100% Total 118 100% Case No. Map Change Date Acres Percent No 0 0% Zone SubType Description Acres Percent AREA OF MINIMAL FLOOD HAZARD Outside 500-year Floodplain × 93.97 79.6% A 100-year Floodplain 24.03 20.4% Total 118.00 100% Panel Effective Date Acres Percent 17037C0450E 1/2/2009 118 100%

FEMA Report

Flood related information provided by FEMA



Mark Goodwin Phone: 815-741-2226 mgoodwin@bigfarms.com Total

118 100%

MARK GOODWIN PROFESSIONAL BIOGRAPHY

Goodwin & Associates Real Estate, LLC is an experienced Illinois land brokerage firm located in Shorewood, Illinois. We specialize in vacant land sales including farmland and commercial/residential development land. Managing Illinois Land Broker and owner, Mark Goodwin, has extensive background in both agriculture and Real Estate, which provides him the knowledge to effectively negotiate and close transactions.

Since 1996, Mark Goodwin has successfully provided brokerage services to landowners throughout the Midwest earning him the title of Accredited Land Consultant, (ALC) designated by the Realtors Land Institute. Throughout his life experiences Mark has acquired a unique background of understanding both the agricultural side of land sales as well as the development side and has made numerous valuable contacts with land owners, brokers and developers. Mark was awarded Illinois Land Broker of the Year in 2011 by the Illinois RLI Chapter.



www.bigfarms.com

AGENCY DISCLOSURE

Goodwin & Associates Real Estate, LLC has previously entered into an agreement with a client to provide certain real estate Illinois brokerage services through a Broker Associate who acts as that client's designated agent. As a result, **Broker Associate will not be acting as your agent but as agent of the seller**.

DISCLAIMER

These materials were prepared by Goodwin & Associates Real Estate, LLC, and contain selected information pertaining to the Property, and do not purport to be all-inclusive or to contain all of the information which prospective investors or users may desire. Additional information and an opportunity to inspect the Property will be made available upon request. Neither the Owner nor Goodwin & Associates Real Estate, LLC, nor any of their respective directors, officers, employees, shareholders or affiliates have made any representation or warranty, express or implied, as to the accuracy or completeness of this Presentation of any of its contents, and no legal commitment or obligation shall arise by reason of the Presentation or its contents. While we obtained the information above from sources we believe to be reliable, we have not verified the occupancy and make no guaranty, warranty or representation about it. It is submitted subject to the possibility of errors, corrections, change of price, or withdrawal without notice. If we have included projections, opinions, assumptions, or estimates they are for the purpose of example only, and may not represent current or future performance of the property. You, your tax, and legal advisers should conduct your own investigations of the property and the transaction.

