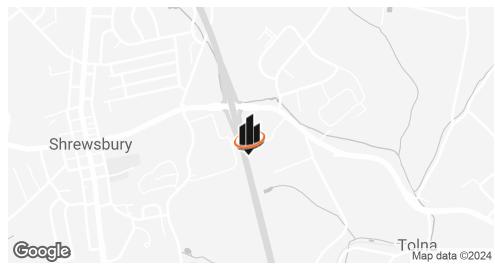


karen.neiderer@svn.com

PROPERTY SUMMARY





OFFERING SUMMARY

| SALE PRICE: | \$2,200,000 |
|---------------|--|
| LOT SIZE: | 5.83 Acres |
| PRICE / ACRE: | \$377,358 |
| ZONING: | Commercial |
| APN: | 4500CJ0037J000000, 45000CJ0037L000000 |

PROPERTY OVERVIEW

Two parcels totaling 5.83 acres located in Shrewsbury with high visibility from both North and South I-83. Surrounded by national and local retailers. Zoned commercial, offering various uses from mixed use, storage, hotel, and restaurant users.

PROPERTY HIGHLIGHTS

- Development opportunity
- Located near Johnson Control headquarters
- Minutes from Pennsylvania and Maryland border
- EDUs available
- Average Daily Traffic Volume: 23, 890 VPD North on I-83
- Average Daily Traffic Volume: 27,315 VPD South on I-83

KAREN NEIDERER

O: 717.737.2422 x1004 karen.neiderer@svn.com

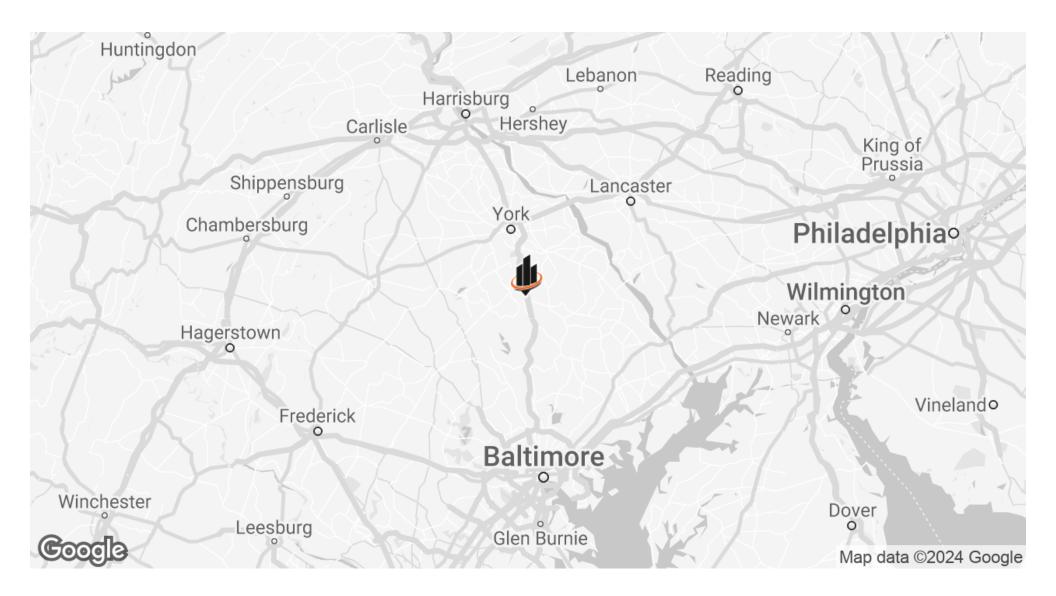
RETAIL MAP



KAREN NEIDERER

O: 717.737.2422 x1004 karen.neiderer@svn.com

LOCATION MAP



KAREN NEIDERER

O: 717.737.2422 x1004

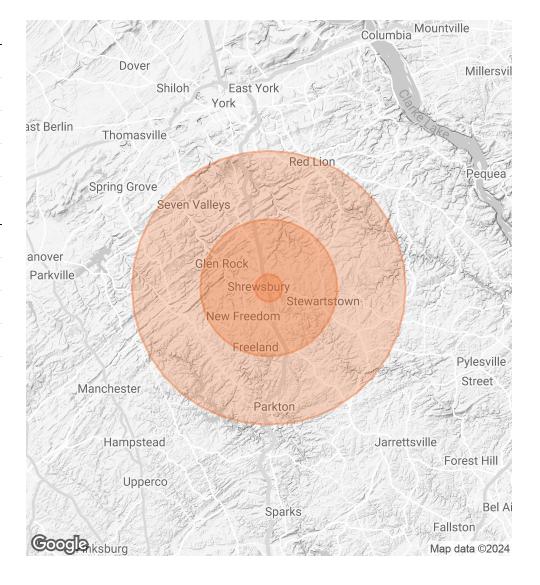
karen.neiderer@svn.com

DEMOGRAPHICS MAP & REPORT

| POPULATION | 1 MILE | 5 MILES | 10 MILES |
|----------------------|--------|---------|----------|
| TOTAL POPULATION | 1,667 | 29,400 | 96,416 |
| AVERAGE AGE | 43.4 | 41.9 | 41.4 |
| AVERAGE AGE (MALE) | 42.0 | 41.0 | 40.9 |
| AVERAGE AGE (FEMALE) | 45.1 | 42.8 | 41.8 |
| HOUSEHOLDS & INCOME | 1 MILE | 5 MILES | 10 MILES |

| TOTAL HOUSEHOLDS | 664 | 11,157 | 36,904 |
|---------------------|-----------|-----------|-----------|
| # OF PERSONS PER HH | 2.5 | 2.6 | 2.6 |
| AVERAGE HH INCOME | \$80,384 | \$81,859 | \$81,090 |
| AVERAGE HOUSE VALUE | \$260,274 | \$274,180 | \$283,948 |

2020 American Community Survey (ACS)



KAREN NEIDERER

O: 717.737.2422 x1004

karen.neiderer@svn.com