FREMONT SQUARE

±14,800 SF AVAILABLE FOR SUBLEASE

920 N. VENTURA ROAD, OXNARD, CA 93030



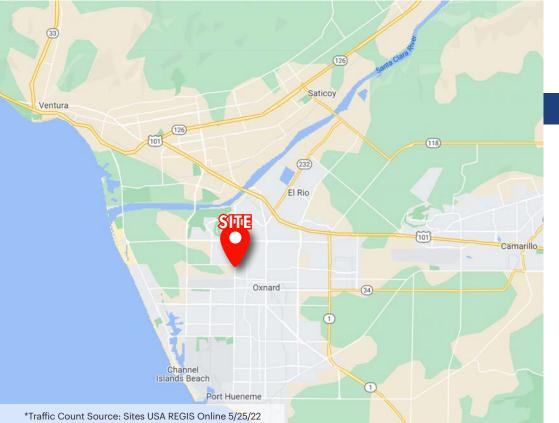
LOCKEHOUSE



CONTACT US (805) 684-7767

Natalie V. Wagner | natalie@lockehouse.com | License #01868161 Mike Hieshima | mike@lockehouse.com | License #00994298 Justin Romain | justin@lockehouse.com | License #02001714







ABOUT OXNARD

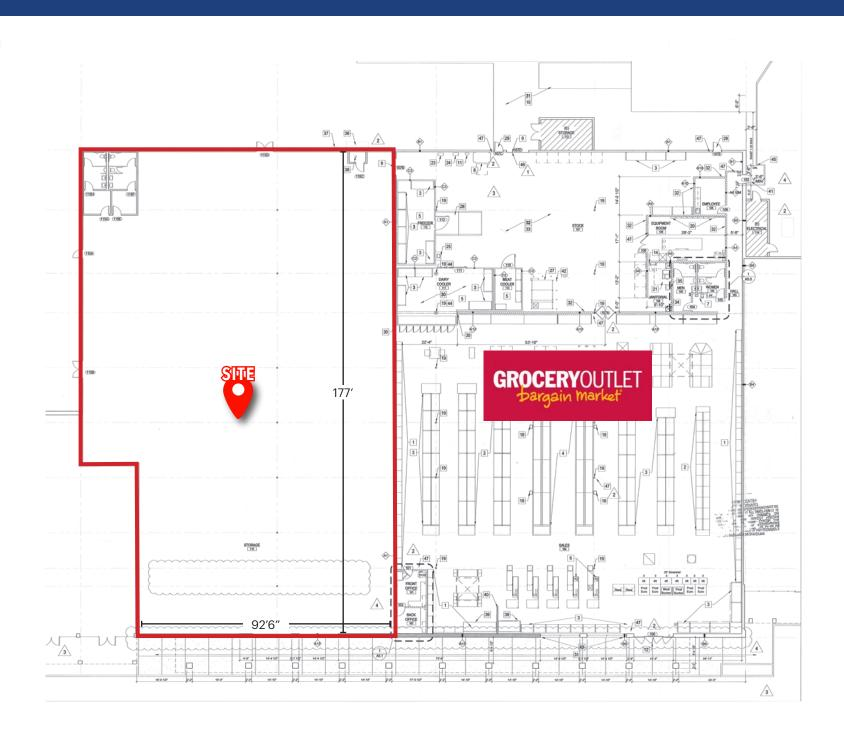
Oxnard is a seaside community located 60 miles northwest of Los Angeles and is the most populated city in Ventura County with over 200,000 people. It is part of the larger Oxnard Plain, which is a hub for agriculture, defense, industry and transportation, including the regional Oxnard Airport. Oxnard is known as the "Strawberry Capital of California."

LOCATION DESCRIPTION

Fremont Square is a 160,000 SF neighborhood shopping center anchored by Grocery Outlet, dd's discounts, Rite Aid, and Dollar Tree. Located at the western edge of Oxnard, the property faces North Ventura Road with good traffic counts and surrounded by residential; it is less than 2 miles from the Oxnard Airport. The site is an excellent opportunity for a larger retailer in the market, or it could be used as a storage/warehouse.

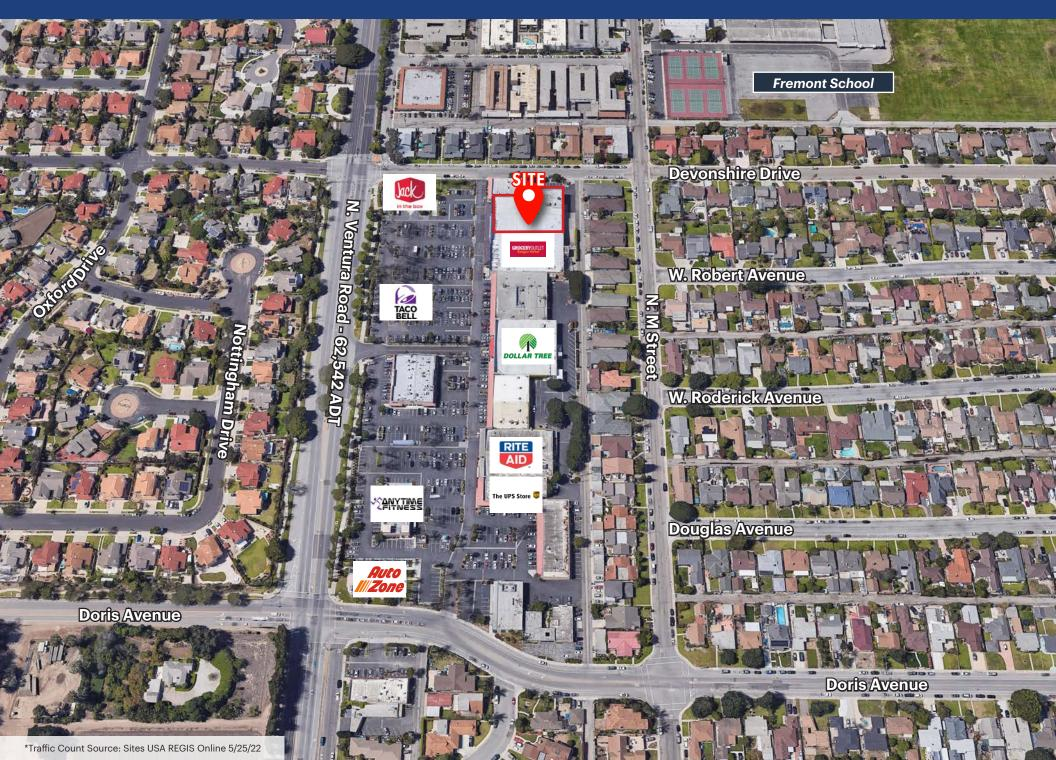
PROPERTY PROFILE

AVAILABLE SPACE	±14,800 SF
TRAFFIC COUNT	N. Ventura Rd. 62,542 ADT W. Gonzales Rd. 17,987 ADT
PROPERTY HIGHLIGHTS	 Neighborhood Shopping Center Strong Demographics 8,070 Homes Within 1 Mile 100,000 People in Total Trade Area Contact Agents for More Information



CLOSE UP AERIAL





MARKET AERIAL





DEMOGRAPHICS





POPULATION 1 MILE 3 MILES 5 MILES

27,877 166,996 291,240



ESTIMATED AVERAGE 1 MILE 3 MILES 5 MILES

HOUSEHOLD INCOME \$90,161 \$93,656 \$95,421



TOTAL HOUSEHOLDS 1 MILE 3 MILES 5 MILES

8,070 44,992 83,881



MEDIAN HOME VALUE 1 MILE 3 MILES 5 MILES

\$1,000,000 or **More** 191 1,327 2,869



COLLEGE DEGREE 1 MILE 3 MILES 5 MILES

BACHELOR DEGREE OR 4,059 21,748 42,664



 TOTAL RETAIL
 1 MILE
 3 MILES
 5 MILES

 EXPENDITURES
 \$250.8 M
 \$1.4 B
 \$2.7 B

