**INQUIRE FOR MORE INFORMATION** 

### 0.406 Acres & 0.880 Acres

423 & 455 N. State Street Westerville, Ohio 43082





470 Olde Worthington Road, Suite 101 Westerville, OH 43082

P: 614-540-2404 | F: 614-540-2426

www.drk-realty.com





# AMIE LENHART Sales and Leasing Agent, Realtor <u>alenhart@drk-realty.com</u> (614) 893-3513

**INOUIRE FOR MORE INFORMATION** 

### 0.406 Acres & 0.880 Acres 423 & 455 N. State Street Westerville, Ohio 43082

#### **PROPERTY DETAILS**

**Location:** 423 N. State Street (Corner of N. State St & County Line Rd) City of Westerville in Delaware County. Excellent frontage on N. State Street, South of Polaris Parkway & Polaris Fashion Mall. North of Historic Downtown Westerville and Close Access to I-270 Columbus Outer Belt & 20 Minutes From The John Glenn Columbus International Airport.

Parcel Number: 31733401030000

**Asking Price:** \$439,000

Property Type: Raw Land

**Topography:** Level

Lot Size: 0.406 Acres

Highlights: Westerville Taxes & School District

# O.40600 Acres City of Westerville City of visitative

### **Property Description Per The City of Delaware Auditor Site:**

Zoned: Residential

Land Type: A1- Primary Site

Use Code: 500 - Residential Vacant Land

Buyer Will Need To Go Before The City of Westerville for Rezoning and Approvals.

INQUIRE FOR MORE INFORMATION

### 0.406 Acres & 0.880 Acres

423 & 455 N. State Street Westerville, Ohio 43082

423 N. State Street



**INOUIRE FOR MORE INFORMATION** 

### 0.406 Acres & 0.880 Acres 423 & 455 N. State Street Westerville, Ohio 43082

#### **PROPERTY DETAILS**

**Location:** 455 N. State Street. City of Westerville in Delaware County.

Excellent frontage on N. State Street, South of Polaris Parkway & Polaris Fashion Mall. North of Historic Downtown Westerville and Close Access to I-270 Columbus Outer Belt & 20 Minutes From The John Glenn Columbus International Airport.

Parcel Number: 31733401032000

**Asking Price:** \$377,000

Property Type: Raw Land

Topography: Level

Lot Size: 0.880 Acres

Highlights: Westerville Taxes & School District

# 

### **Property Description Per The City of Delaware Auditor Site:**

Zoned: Residential

Land Type: A1- Primary Site

• Use Code: 500 - Residential Vacant Land

Buyer Will Need To Go Before The City of Westerville for Rezoning and Approvals.

INQUIRE FOR MORE INFORMATION

### 0.406 Acres & 0.880 Acres

423 & 455 N. State Street Westerville, Ohio 43082

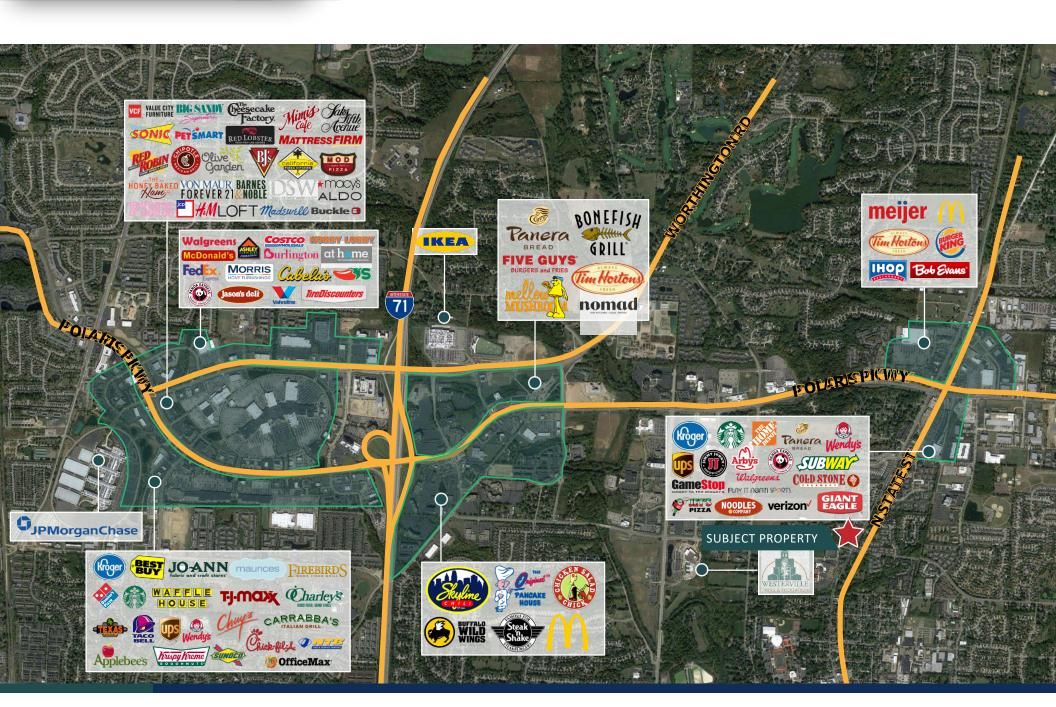
455 N. State Street



**INQUIRE FOR MORE INFORMATION** 

### 0.406 Acres & 0.880 Acres

423 & 455 N. State Street Westerville, Ohio 43082

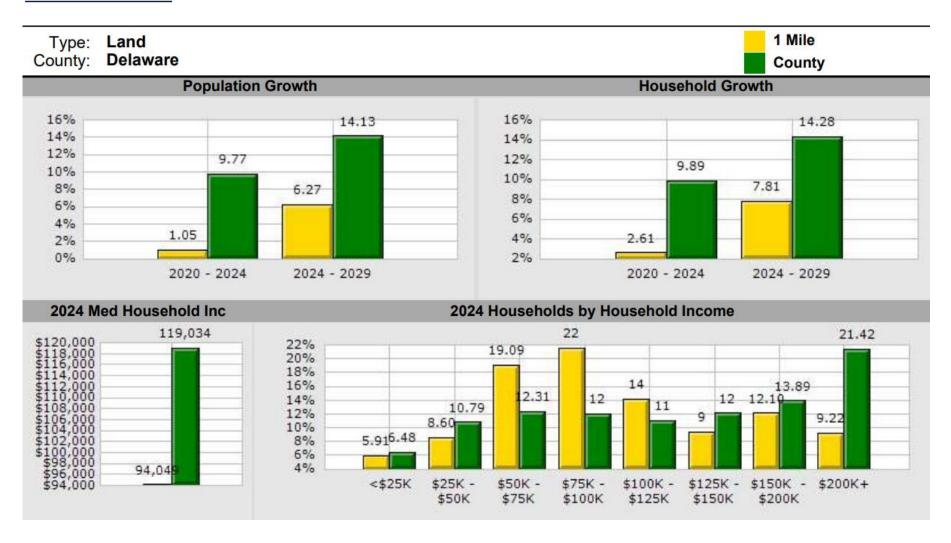


**INOUIRE FOR MORE INFORMATION** 

### 0.406 Acres & 0.880 Acres

423 & 455 N. State Street Westerville, Ohio 43082

### **DEMOGRAPHICS**

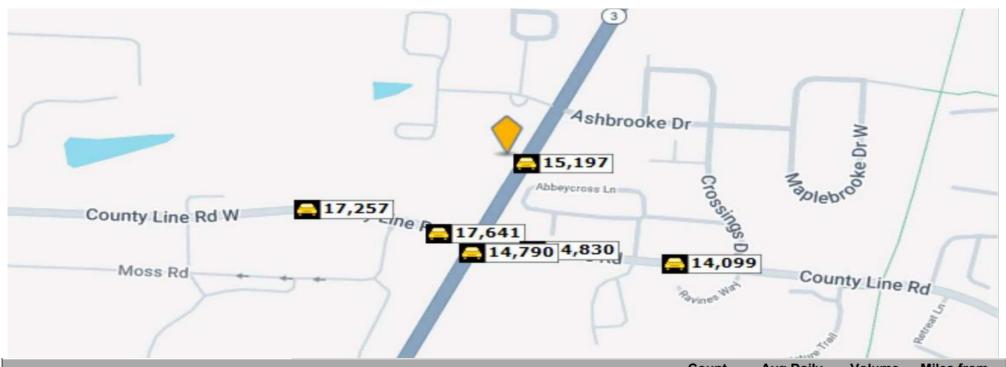


**INQUIRE FOR MORE INFORMATION** 

### 0.406 Acres & 0.880 Acres

423 & 455 N. State Street Westerville, Ohio 43082

### **TRAFFIC COUNT**



	Street	Cross Street	Cross Str Dist	Count Year	Avg Daily Volume	Volume Type	Miles from Subject Prop
	N State St	Ashbrooke Dr	0.06 NE	2020	15,807	MPSI	.02
	N State St	Ashbrooke Dr	0.06 NE	2022	15,197	MPSI	.02
	West County Line Road	N State St	0.03 E	2022	17,641	MPSI	.09
4	East County Line Road	N State St	0.04 W	2022	14,830	MPSI	.09
	N State St	County Line Rd	0.02 NE	2022	14,333	MPSI	.09
	North State Street	County Line Rd	0.02 NE	2022	14,790	MPSI	.09
	County Line Rd W	Thompson Ave	0.09 W	2018	18,697	MPSI	.16
1	County Line Rd W	Thompson Ave	0.09 W	2022	17,167	MPSI	.16
9	County Line Rd W	Thompson Ave	0.09 W	2021	17,257	MPSI	.16
1	0 County Line Rd	Abbeycross Ln	0.03 W	2022	14,099	MPSI	.16
- 1							