# INDUSTRIAL - 15,336 SF





### PRICE: \$1,300,000

# **4111 S CR 1276** Midland, TX 79711

John Elphick, CCIM 432.553.9253 john@moriahgroup.net

303 West Wall Street, Midland, TX 79701 432.682.2510 | moriahbrokerageservices.com

4111 S CR 1276 Midland, TX 79711



#### **Property Description**

Built for the Permian. Central location. Robust construction. Office and lower 7' of shop is exposed aggregate concrete panels. 22' eave height in shop with 5Ton crane, heavy electricity, gas heaters, air, paint booth, skylights, 4 – 14'x16' OHDs. Yard and parking is all asphalt. 2 Bedroom, kitchen, bath, and garage living unit in line with office.

#### **Property Highlights**

- 6000 SF Fabrication facility with heavy electrical and 5T crane
- 5000 SF warehouse/assembly/parts
- 2500 SF office
- 2000 SF residential unit
- Easy access to I-20, Bus 20, and FM 1788

#### Location Description

Ideal central location south of the Midland International Airport, ½ mile east of FM 1788, one block north of I-20. Easy access to FM 1788, I-20 and Bus 20.

Offering Summary	
Sale Price:	\$1,300,000
Lot Size:	2.8 Acres
Building Size:	15,336 SF





4111 S CR 1276 Midland, TX 79711






4111 S CR 1276 Midland, TX 79711





## 4111 S CR 1276 Midland, TX 79711





## 4111 S CR 1276 Midland, TX 79711




















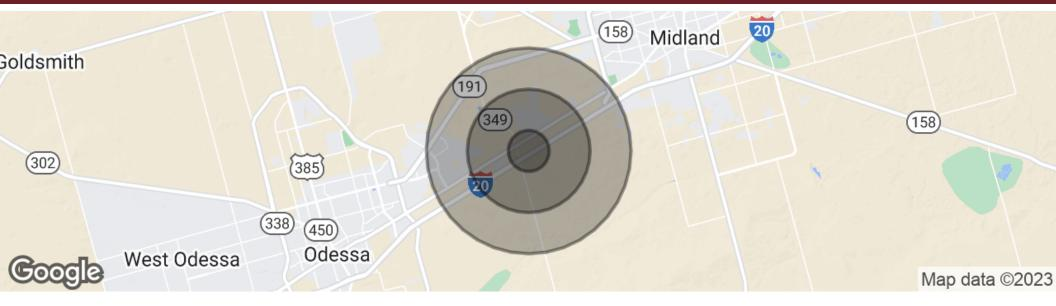








4111 S CR 1276 Midland, TX 79711



Population	1 Mile	3 Miles	5 Miles
Total Population	328	2,469	10,069
Average Age	29.8	30.3	33.6
Average Age (Male)	29.1	29.1	32.7
Average Age (Female)	31.0	31.4	33.6

Households & Income	1 Mile	3 Miles	5 Miles
Total Households	109	931	4,220
# of Persons per HH	3.0	2.7	2.4
Average HH Income	\$87,658	\$87,924	\$100,528
Average House Value	\$148,862	\$180,745	\$202,510

\* Demographic data derived from 2020 ACS - US Census



# 4111 S CR 1276

Midland, TX 79711

Contact Broker:

John Elphick, CCIM 432.553.9253 john@moriahgroup.net



303 West Wall Street, Midland, TX 79701 432.682.2510 | moriahbrokerageservices.com