

DAVID GUARDADO

CALDRE #1837493 818.380.9972 DAVIDG@CBM1.COM CBM1.COM

INVESTMENTS

INVESTMENTS

FEATURES & AMENITIES

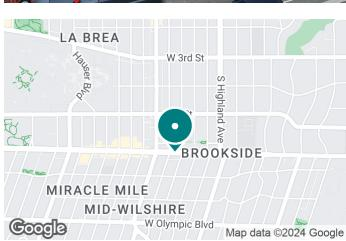
5162-5180 WILSHIRE BLVD | LOS ANGELES, CA 90036

BROCHURE | PAGE 2









NEIGHBORING RETAILERS





| DEMOGRAPHICS | 1 MILE | 3 MILES | 5 MILES |
|-------------------|----------|----------|-----------|
| Total Households | 19,006 | 201,315 | 447,189 |
| Total Population | 40,922 | 466,352 | 1,096,335 |
| Average HH Income | \$99,459 | \$68,703 | \$69,862 |

FEATURES & AMENITIES

- End-Cap Space +/- 1175 SF Available
- Adjacent to Future Metro Station
- Pole Signage Available
- Major Retail Corridor
- Neighbored by Luxury Apartments
- · Perfect for pet related use
- Excellent Demographics
- 1 mile pop. 42,132, avg. income
- \$98,527
- 3 mile pop. 526,975, avg. income \$67,327
- 1 block east of La Brea
- 1 mile east of LA County Museum of Art
- (LACMA)

EXCLUSIVELY REPRESENTED BY

DAVID GUARDADO



PROPERTY SUMMARY

5162-5180 WILSHIRE BLVD | LOS ANGELES, CA 90036

BROCHURE | PAGE 3



PROPERTY HIGHLIGHTS

- End-Cap Space +/- 1175 SF Available
- · Adjacent to Future Metro Station
- Pole Signage Available
- Major Retail Corridor
- Neighbored by Luxury Apartments
- Perfect for pet related use
- Excellent Demographics
- 1 mile pop. 42,132, avg. income
- \$98,527
- 3 mile pop. 526,975, avg. income \$67,327
- 1 block east of La Brea

4,0,32,

DAVID GUARDADO

CALDRE #1837493 818.380.9972 DAVIDG@CBM1.COM

OFFERING SUMMARY

| Lease Rate: | \$3.40 SF/month (NNN) |
|----------------|-----------------------|
| Available SF: | 1,174 SF |
| Lot Size: | 19,856 SF |
| Building Size: | 10,036 SF |

| DEMOGRAPHICS | 1 MILE | 3 MILES | 5 MILES |
|-------------------|----------|----------|-----------|
| Total Households | 19,006 | 201,315 | 447,189 |
| Total Population | 40,922 | 466,352 | 1,096,335 |
| Average HH Income | \$99,459 | \$68,703 | \$69,862 |



LEASING


BROKERAGE

INVESTMENTS

ADDITIONAL PHOTOS

5162-5180 WILSHIRE BLVD | LOS ANGELES, CA 90036

BROCHURE | PAGE 4



DAVID GUARDADO



LOCATION MAP

5162-5180 WILSHIRE BLVD | LOS ANGELES, CA 90036

BROCHURE | PAGE 5



DAVID GUARDADO



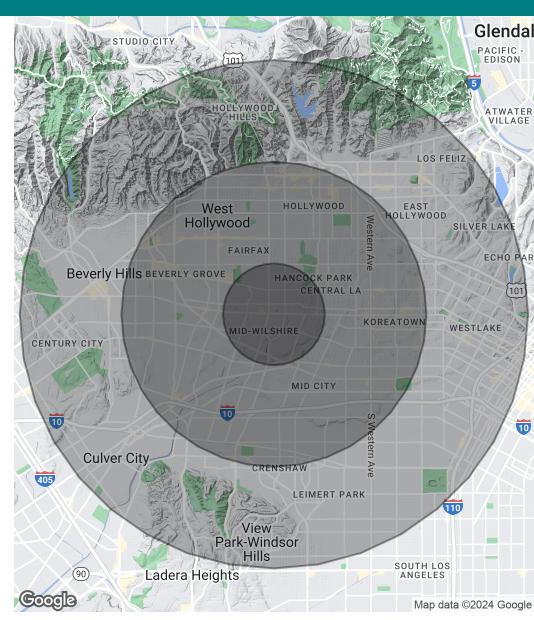
DEMOGRAPHICS MAP & REPORT

5162-5180 WILSHIRE BLVD | LOS ANGELES, CA 90036

BROCHURE | PAGE 6

| POPULATION | 1 MILE | 3 MILES | 5 MILES |
|---------------------------------------|----------------------|------------------------|------------------------|
| Total Population | 40,922 | 466,352 | 1,096,335 |
| Average Age | 35.5 | 35.1 | 35.2 |
| Average Age (Male) | 34.8 | 34.1 | 34.1 |
| Average Age (Female) | 36.5 | 36.5 | 36.4 |
| | | | |
| | | | |
| HOUSEHOLDS & INCOME | 1 MILE | 3 MILES | 5 MILES |
| HOUSEHOLDS & INCOME Total Households | 1 MILE 19,006 | 3 MILES 201,315 | 5 MILES 447,189 |
| | | | |
| Total Households | 19,006 | 201,315 | 447,189 |
| Total Households # of Persons per HH | 19,006 | 201,315 | 447,189 |

^{*} Demographic data derived from 2020 ACS - US Census



DAVID GUARDADO