

11520 Oakhurst Rd, Largo, FL 33774

For More Information:

813-254-6756 | EXT

Michael Braccia, P.A. | mike@baystreetcommercial.com





11520 Oakhurst Rd, Largo, FL 33774

Executive Summary



OFFERING SUMMARY

Available SF:	1,100 SF
---------------	----------

Lease Rate: \$2,200.00 per

month (MG)

Lot Size: 12,314 SF

Year Built: 1974

Building Size: 2.680 SF

Renovated: 1985

Zoning: P-1

Market: Tampa-St

> Petersburg-Clearwater

Traffic Count: 14,500

PROPERTY OVERVIEW

This 1,100 SF office space is available for lease and is located on Oakhurst Road just east of Indian Rocks Beach near busy Walsingham Road. The building entryway opens into a large waiting area and reception office with built-in desk and copy / storage area with an adjacent customer restroom. There are three private windowed offices and an additional private staff restroom and break room in the rear of the space with a rear access door. The site has ample parking and is surrounded by supportive residential uses and many large retailers such as Publix, Walmart, Walgreens, CVS and several restaurants. Just a few minutes over the Causeway to Indian Rocks Beach, this is the perfect size office for a 5-6 employee operation or those just outgrowing executive office space. Traffic count of 14,500 VPD on nearby Walshingham Road.

1,100 SF - Initial estimated monthly rent: \$2,200/month MG plus applicable tax

LOCATION OVERVIEW

Located in Largo just off Walsingham Road via Ulmerton Road, offering easy access to all surrounding areas.





11520 Oakhurst Rd, Largo, FL 33774

Additional Photos

















11520 Oakhurst Rd, Largo, FL 33774

Additional Photos













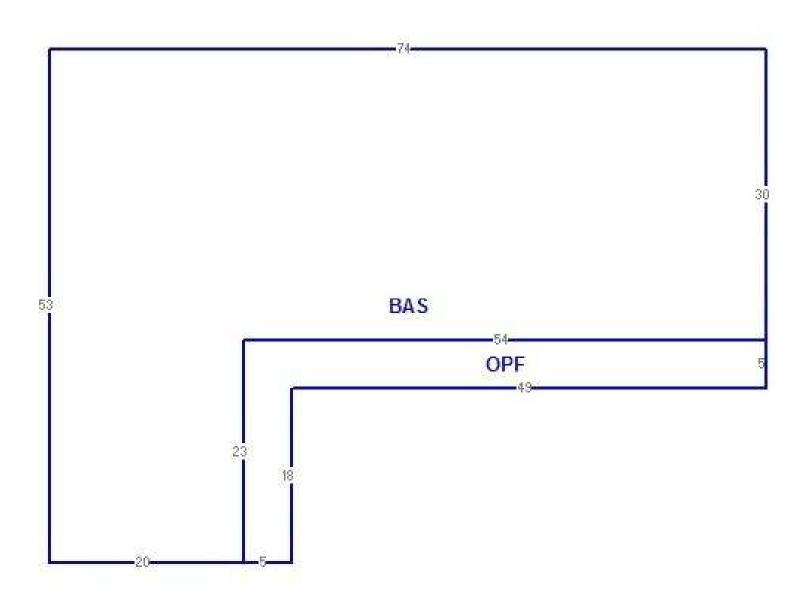






11520 Oakhurst Rd, Largo, FL 33774

Floor Plan

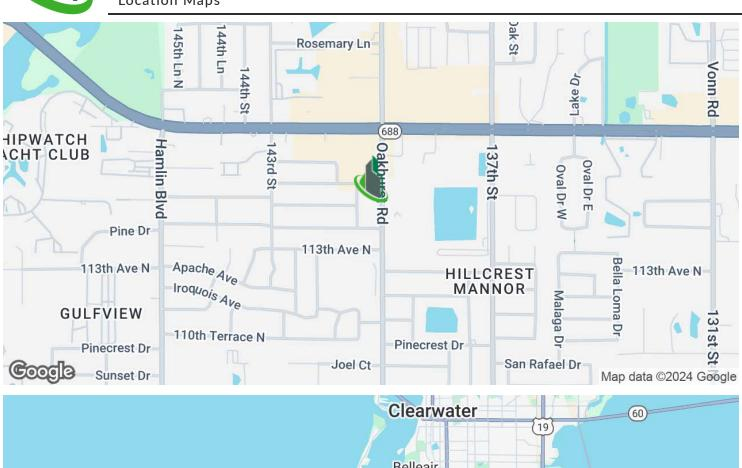


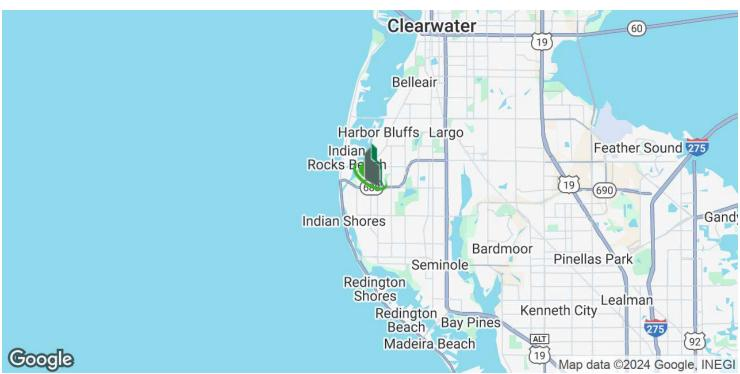




11520 Oakhurst Rd, Largo, FL 33774

Location Maps










11520 Oakhurst Rd, Largo, FL 33774

Aerial Map







11520 Oakhurst Rd, Largo, FL 33774

Retailer Map

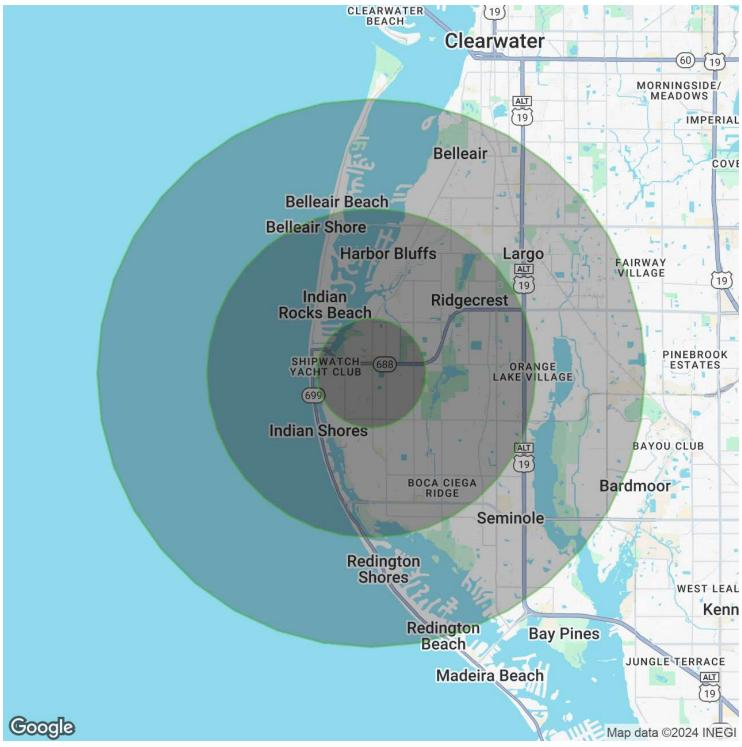






11520 Oakhurst Rd, Largo, FL 33774

Demographics Map & Report







11520 Oakhurst Rd, Largo, FL 33774

Demographics Map & Report

POPULATION	1 MILE	3 MILES	5 MILES
Total Population	11,594	69,072	146,831
Median age	52	49	50
Median age (Male)	51	48	49
Median age (Female)	53	50	51
HOUSEHOLDS & INCOME	1 MILE	3 MILES	5 MILES
Total households	5,505	31,181	68,973
# of persons per HH	2.1	2.2	2.1
Average HH income	\$98,784	\$107,009	\$103,031
Average house value	\$419,442	\$468,523	\$424,222
ETHNICITY (%)	1 MILE	3 MILES	5 MILES
Hispanic	8.3%	8.5%	9.3%
RACE	1 MILE	3 MILES	5 MILES
IVACE	TIVILL	OTHIELD	3 MILLS
Total Population - White	9,937	56,496	118,815
Total Population - White	9,937	56,496	118,815
Total Population - White % White	9,937 85.7%	56,496 81.8%	118,815 80.9%
Total Population - White % White Total Population - Black	9,937 85.7% 273	56,496 81.8% 3,498	118,815 80.9% 6,778
Total Population - White % White Total Population - Black % Black	9,937 85.7% 273 2.4%	56,496 81.8% 3,498 5.1%	118,815 80.9% 6,778 4.6%
Total Population - White % White Total Population - Black % Black Total Population - Asian	9,937 85.7% 273 2.4%	56,496 81.8% 3,498 5.1% 1,411	118,815 80.9% 6,778 4.6% 3,923
Total Population - White % White Total Population - Black % Black Total Population - Asian % Asian	9,937 85.7% 273 2.4% 204 1.8%	56,496 81.8% 3,498 5.1% 1,411 2.0%	118,815 80.9% 6,778 4.6% 3,923 2.7%
Total Population - White % White Total Population - Black % Black Total Population - Asian % Asian Total Population - Hawaiian	9,937 85.7% 273 2.4% 204 1.8%	56,496 81.8% 3,498 5.1% 1,411 2.0%	118,815 80.9% 6,778 4.6% 3,923 2.7%
Total Population - White % White Total Population - Black % Black Total Population - Asian % Asian Total Population - Hawaiian % Hawaiian	9,937 85.7% 273 2.4% 204 1.8% 8	56,496 81.8% 3,498 5.1% 1,411 2.0% 52 0.1%	118,815 80.9% 6,778 4.6% 3,923 2.7% 155 0.1%
Total Population - White % White Total Population - Black % Black Total Population - Asian % Asian Total Population - Hawaiian % Hawaiian Total Population - American Indian	9,937 85.7% 273 2.4% 204 1.8% 8 0.1%	56,496 81.8% 3,498 5.1% 1,411 2.0% 52 0.1%	118,815 80.9% 6,778 4.6% 3,923 2.7% 155 0.1%
Total Population - White % White Total Population - Black % Black Total Population - Asian % Asian Total Population - Hawaiian % Hawaiian Total Population - American Indian % American Indian	9,937 85.7% 273 2.4% 204 1.8% 8 0.1% 26	56,496 81.8% 3,498 5.1% 1,411 2.0% 52 0.1% 157	118,815 80.9% 6,778 4.6% 3,923 2.7% 155 0.1% 494 0.3%

TRAFFIC COUNTS

Oakhurst Rd & Walsingham Rd 14,500/day



^{*} Demographic data derived from 2020 ACS - US Census