

45 AC SHOREWOOD FARM

W Seil Road Shorewood IL 60404

For more information contact:

Mark Goodwin 1-815-741-2226 mgoodwin@bigfarms.com

Goodwin & Associates Real Estate, LLC is an AGENT of the SELLERS.





County: Will Township: Troy

Gross Land Area: 45.71 Acres

Property Type: Agricultural Farmland

Possible Uses: Agricultural Production, Possible Development

 Total Investment:
 \$2,056,950.00

 Unit Price:
 \$45,000 per Acre

Productivity Index (PI): 128.8

Buildings: No Buildings

Zoning: A-1, Agriculture



An approximate 45 acres of vacant farmland available now just outside the western city limits of Shorewood, IL, and just down the road from Four Seasons Park. With 44.07 tillable acres, a soil PI of 128.8, and with close access to highways like Route 52, I-80, and I-55. Local amenities include shopping, restaurants, recreational opportunities and excellent schools. Lake Michigan water will be available in 2027. This site has townhome or duplex home potential. Excellent location on Seil road across from Minooka Grade school owned land.

Shorewood, IL presents a compelling case for real estate development due to its strategic location, burgeoning community, and robust economic prospects. Situated within proximity to major transportation routes like Interstate 55 and Illinois Route 59, Shorewood offers easy accessibility to urban centers while maintaining a tranquil suburban atmosphere. The town boasts a strong local economy supported by diverse industries, providing a stable foundation for residential and commercial projects alike. Additionally, Shorewood benefits from excellent schools, recreational facilities, and a thriving cultural scene, making it highly attractive to families and professionals seeking a balanced lifestyle. With a proactive approach to growth and development, Shorewood exemplifies a promising investment opportunity in the vibrant heart of Will County.

Property Video Available On Website.





LISTING DETAILS

GENERAL INFORMATION

Listing Name: 45 AC Shorewood Farm Tax ID Number/APN: 05-06-18-400-009-0000

Possible Uses: Residential development potential including townhomes or duplexes. Currently being used for

Agricultural Production.

Zoning: A-1, Agriculture

AREA & LOCATION

School District: Minooka CCSD 201 (P-8)

Minooka CCSD 111 (9-12)

Location Description: This property is located in Will County, Troy Township, right outside the western city limits of

Shorewood, IL on W Seil Road. Minooka Grade School District has property on the south side of

Seil road for a future grade school.

Site Description: This mostly flat parcel is of an elongated, rectangular shape running north and and south. The

property is surrounded by farmland on three sides with the south side being frontage on W Seil Road. There are two residential lots bordered on the south side of the property with access/frontage

between the two lots.

Side of Street: This property is located on the north side of W Seil Road.

Highway Access: Route 52 is located 1.4 miles away to the north.

I-55 is located 4.3 miles to the northeast. I-80 is located 4.8 miles to the southwest.

Road Type: Asphalt/Blacktop

Legal Description: PART OF THE NW1/4 SE1/4; PART OF THE NE1/4 SE1/4; PART OF THE SW1/4 SE1/4; PART

OF THE SE1/4 SE1/4 OF SECTION 18, TOWNSHIP 35 NORTH, 9 EAST, WILL COUNTY,

ILLINOIS

Property Visibility: This property is visible from W Seil Road.

Largest Nearby Street: Route 52 is located just to the north of this property.

Transportation: Joliet Amtrak/Metra Train Station is located 9.3 miles to the east.

Chicago Midway Airport is located 38.9 miles to the northeast. Chicago O'Hare Airport is located 46.6 miles to the north.

LAND RELATED

Lot Frontage (Feet): There is approximately 302 feet of frontage on W Seil Road.

Tillable Acres: There are approximately 44.07 tillable acres.

Buildings: There are no buildings on this property.

Zoning Description: Currently zoned A-1, Agriculture

Flood Plain or Wetlands: Please see included FEMA Map and Wetland Map provided by Surety Maps.

Topography: Please see included topographical maps provided by Surety Maps.

FSA Data: 44.07 Farmland acres.

43.76 Cropland acres.

Corn base of 31.4 acres with a PLC Yield of 146 bushels per acre. Soybean base of 12.1 acres with a PLC Yield of 47 bushels per acre.

Soil Type: 50.4% Symerton silt loam (294B)

45.5% Ashkum silty clay loam (232A)

4.1% Andres silt loam (293B)

Please see included Soil Map provided by Surety Maps.

Available Utilities: Utilities are available from the Village of Shorewood.

FINANCIALS

Finance Data Year: 2022 Taxes, Paid 2023



Real Estate Taxes: 2022 Taxes: \$1,574.18 or approximately \$35 per acre.

Investment Amount: \$2,056,950.00 or \$45,000 per acre

LOCATION

Address: W Seil Road, Shorewood, IL 60404

County: Will County





PROPERTY MAP







DRONE PHOTO 1





Mark Goodwin Phone: 815-741-2226 mgoodwin@bigfarms.com

Page 5 of 14



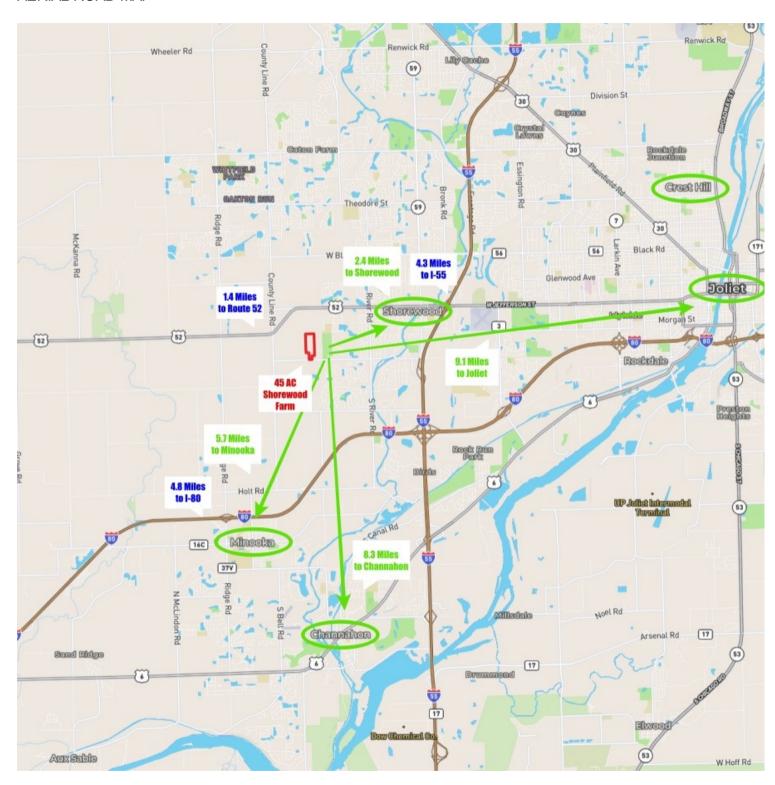
DRONE PHOTO 2







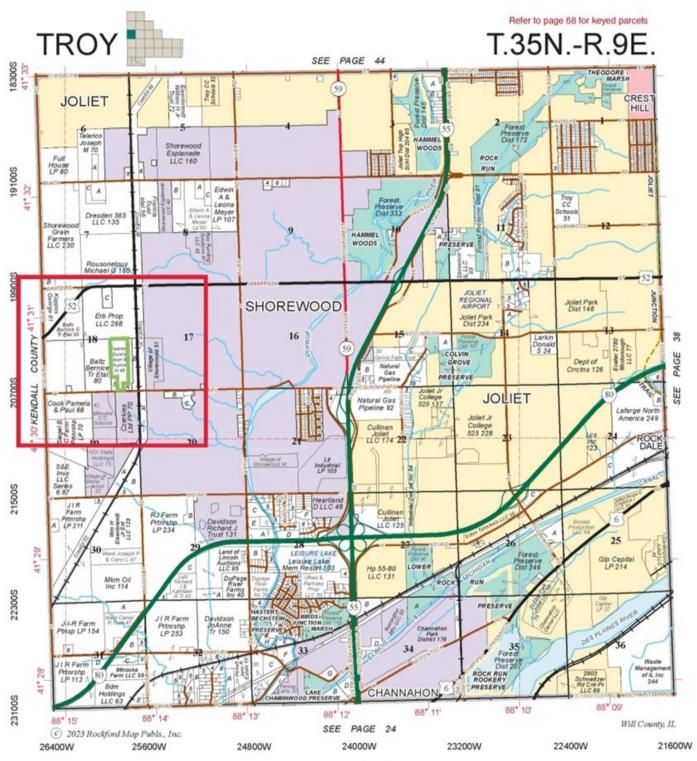
AERIAL ROAD MAP





www.bigfarms.com

PLAT MAP



Plat Map reprinted with permission of Rockford Map Publishers, Inc.





FSA AERIAL MAP








TOPO CONTOURS MAP







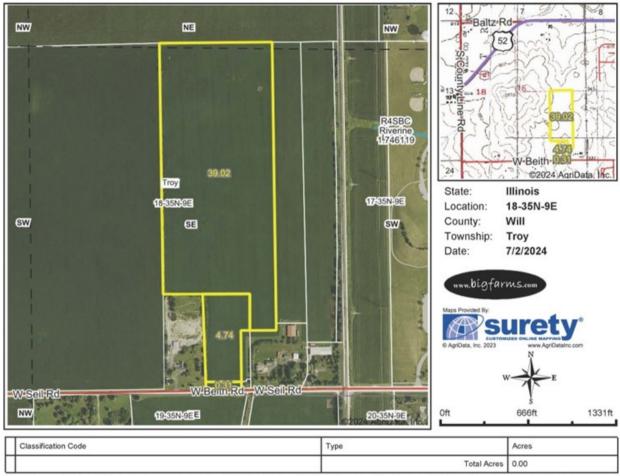
TOPO HILLSHADE MAP







WETLAND MAP



Data Source: National Wetlands Inventory website. U.S. Dol, Fish and Wildlife Service, Washington, D.C. http://www.fws.gov/wetlands/





FEMA MAP



Name		Number		County		NFIP Participation		Acres	Percent
WILL COUNTY 170695		170695	V	Will		Regular		44.07	100%
							Total	44.07	100%
Map Change C			Date	Date		Case No.		Acres	Percent
No								0	0%
Zone	SubType				Description			Acres	Percent
Х	AREA OF MINIMAL FLOOD HAZARD				Outside 500-year Floodplain			44.07	100%
	Ò						Total	44.07	100%
Panel				Effective Date			Acres	Percent	
17197C0140G				2/15/2019			44.07	100%	
				10			Total	44.07	100%





MARK GOODWIN PROFESSIONAL BIOGRAPHY

Goodwin & Associates Real Estate, LLC is an experienced Illinois land brokerage firm located in Shorewood, Illinois. We specialize in vacant land sales including farmland and commercial/residential development land. Managing Illinois Land Broker and owner, Mark Goodwin, has extensive background in both agriculture and Real Estate, which provides him the knowledge to effectively negotiate and close transactions.

Since 1996, Mark Goodwin has successfully provided brokerage services to landowners throughout the Midwest earning him the title of Accredited Land Consultant, (ALC) designated by the Realtors Land Institute. Throughout his life experiences Mark has acquired a unique background of understanding both the agricultural side of land sales as well as the development side and has made numerous valuable contacts with land owners, brokers and developers. Mark was awarded Illinois Land Broker of the Year in 2011 by the Illinois RLI Chapter.



AGENCY DISCLOSURE

Goodwin & Associates Real Estate, LLC has previously entered into an agreement with a client to provide certain real estate Illinois brokerage services through a Broker Associate who acts as that client's designated agent. As a result, **Broker Associate will not be acting as your agent but as agent of the seller**.

DISCLAIMER

These materials were prepared by Goodwin & Associates Real Estate, LLC, and contain selected information pertaining to the Property, and do not purport to be all-inclusive or to contain all of the information which prospective investors or users may desire. Additional information and an opportunity to inspect the Property will be made available upon request. Neither the Owner nor Goodwin & Associates Real Estate, LLC, nor any of their respective directors, officers, employees, shareholders or affiliates have made any representation or warranty, express or implied, as to the accuracy or completeness of this Presentation of any of its contents, and no legal commitment or obligation shall arise by reason of the Presentation or its contents. While we obtained the information above from sources we believe to be reliable, we have not verified the occupancy and make no guaranty, warranty or representation about it. It is submitted subject to the possibility of errors, corrections, change of price, or withdrawal without notice. If we have included projections, opinions, assumptions, or estimates they are for the purpose of example only, and may not represent current or future performance of the property. You, your tax, and legal advisers should conduct your own investigations of the property and the transaction.

